Greater Sage-Grouse

Conservation Plan



Northern Eagle County and Southern Routt County

Final – September 1, 2004

Prepared by Northern Eagle/Southern Routt Work Group

Northern Eagle/Southern Routt Greater Sage-Grouse Conservation Plan

September 1, 2004

Prepared by

Northern Eagle/Southern Routt Greater Sage-Grouse Work Group

Copies of the Plan may be obtained from:

Colorado Division of Wildlife, Wildlife Research Center Library, 317 West Prospect Road, Fort Collins, CO 80526 (970)-472-4353

Colorado Division of Wildlife, Steamboat Springs Service Center, 925 Weiss Drive, Steamboat Springs, CO 80487 (970)-870-2197

Colorado Division of Wildlife, Glenwood Springs Service Center, 50633 Highway 6 & 24, Glenwood Springs, 81601 (970)-947-2920

The Work Group may be contacted via the Colorado Division of Wildlife at:

Colorado Division of Wildlife, Steamboat Springs Service Center, 925 Weiss Drive, Steamboat Springs, CO 80487 (970)-870-2197

Literature citation should read as follows:

Northern Eagle/Southern Routt Greater Sage-Grouse Work Group. 2004. Northern Eagle/Southern Routt Greater Sage-Grouse Conservation Plan. Colorado Division of Wildlife, Denver, Colorado.

EXECUTIVE SUMMARY	1
I. STATUS UPDATE	2
II. INTRODUCTION	2
A. Purpose	2
B. Guiding principles	3
C. Process	3
III. THE NORTHERN EAGLE/SOUTHERN ROUTT ENVIRONMENT	4
A. Area Boundary	4
B. Description of Eagle and Colorado Valleys (Northern Eagle County)	4
C. Description of Upper Yampa Valley Area (Southern Routt County)	8
IV. SPECIES DESCRIPTION, DISTRIBUTION, AND POPULATION MONI	TORING 9
A. Species Description	9
B. Sage-grouse Distribution	
C. Population Monitoring	11
V. LIFE HISTORY AND HABITAT REQUIREMENTS	12
A. Introduction	12
B. Breeding Habitat Strutting Grounds Prelaying Habitat Nesting Habitat Early Brood-rearing	
C. Summer - Late Brood-rearing Habitats	16
D. Winter	16
E. Food Habits Breeding Habitats Summer - Late Brood-rearing Winter	
F. Survivorship and Life Span	22

VI. POSSIBLE FACTORS CONTRIBUTING TO SAGE-GROUSE DECLINE	22
VII. CONSERVATION STRATEGY	24
A. Northern Eagle/Southern Routt Area Goals and Objectives	24
Greater Sage-Grouse Population Goal:	
Greater Sage-Grouse Habitat Goal:	24
VIII. CONSERVATION ACTIONS AND IMPLEMENTATION	25
A. Utilities	
Issues Related to Utilities	
Conservation Actions Relating to Utility Companies (Electric Transmission, Electric Distribution, and Gas).	26
B. Habitat Change	
Issues Related to Habitat Change	
Conservation Actions Relating to Habitat Change	28
C. Disease and Pesticides	
Issues Related to Disease and Pesticides	33
Conservation Actions Relating to Disease and Pesticides	34
D. Land Use Changes and Residential Development	
Issues Related to Land Use Changes and Residential Development	
Conservation Actions Relating to Land Use and Residential Development	34
E. Reservoir Development and other Water-related Issues	36
Issues Related to Reservoir Development and other Water-related Issues	
Conservation Actions Relating to Reservoir Development and other Water-related Issues	37
F. Recreation/Travel Management	
Issues Related to Recreation/Travel Management	
Conservation Actions Relating to Recreation/Travel Management	39
G. Predation	
Issues Related to Predation	
Conservation Actions Relating to Predation	43
H. Grazing	
Issues Related to Grazing.	
Conservation Actions Relating to Domestic Livestock Grazing	
Conservation Actions Relating to Wild Ungulate Grazing	48
I. Hunting	
Issues Related to Hunting	49
IX. MONITORING AND EVALUATION OF CONSERVATION PLANNING EFFORT Conservation Actions Relating to Monitoring and Evaluation	
X. LITERATURE CITED AND OTHER REFERENCES	51

XI. GLOSSARY	59
XII. APPENDICES:61	1
Appendix A: List of Work Group Participants61	1
Appendix B: Possible funding sources for Greater Sage-Grouse habitat improvement projects64	4
Appendix C: Listing factors considered by the U.S. Fish and Wildlife Service in evaluating possible action under the Endangered Species Act	6
Appendix D: Summary of Schneider and Braun 1991 Report66	6
Appendix E: Northern Eagle County Male High Count Greater Sage-Grouse Lek Count Data68	8
Appendix F: Southern Routt County Male High Count Greater Sage-Grouse Lek Count Data7(0
Appendix G: Explanation of Population Index Calculations71	1
XIII. SIGNATURES	,

EXECUTIVE SUMMARY

The Greater Sage-Grouse (*Centrocercus urophasianus*), a species restricted to sagebrush rangelands in western North America, is declining across much of its range. In 1995, the Colorado Division of Wildlife (CDOW) signed a Memorandum of Understanding with the USFWS to develop local conservation plans for species not yet listed under the Endangered Species Act. Conservation plans provide unique opportunities for Work Groups involving resource agencies, private groups and individual landowners to work jointly for more effective conservation of declining species. As a result, the CDOW convened local Work Groups in several population areas in sage-grouse habitat with the goal of developing local conservation plans for Greater Sage-Grouse have been completed for Middle Park and North Park, and a Moffat County Plan is being completed as well.

A local Work Group made up of stakeholders in Northern Eagle and Southern Routt was convened in September 1998. The Group identified several issues affecting Greater Sage-Grouse in the area, decided on a population goal, and began developing possible conservation actions before participation dwindled in 2000. The local Work Group was reconvened in April 2003 to develop a conservation strategy and finalize the Northern Eagle/Southern Routt Greater Sage-Grouse Conservation Plan. This Conservation Plan describes and sets forth a strategy for long-term management of the Greater Sage-Grouse in concert with other resource values and land uses at a landscape scale. Participation by private landowners in this Conservation Plan is strictly voluntary.

The Northern Eagle/Southern Routt Conservation Plan applies to an area that includes the sagebrush rangelands and interspersed vegetation communities north of Interstate 70 west of Edwards to Garfield County and north into Routt County to just north of Phippsburg. The Plan area is largely bounded on the east and west by National Forest. The Greater Sage-Grouse population in the area is small (<500 birds) and current lek count data indicate that both the high count of males and the number of active leks have decreased since lek counts began in the late 1950s. Local landowners also say that they are seeing fewer sage-grouse today than in the past.

Preparation of this Plan has been founded on open communication and discussion to reach agreement on the conservation actions. Since the Work Group reconvened in April 2003, the meetings have been well attended with many local landowners participating. Other members include the affected public land management agencies (BLM and USFS), the NRCS, CSU Extension, and the Nature Conservancy, as well as multiple stakeholders who were invited to discuss specific issues. The Work Group made an effort to notify affected stakeholders interested in single issues. Issues included Utilities, Habitat Change, Disease and Pesticides, Land Use Changes and Residential Development, Reservoir Development and other Water-Related Issues, Recreation and Travel Management, Predation, and Grazing (both domestic and wild ungulate). The Plan also outlines future monitoring and evaluation efforts. Monitoring and evaluation are necessary to assess sage-grouse population and habitat trends in the area, assist in planning cooperative efforts to improve sage-grouse habitats, continually inform affected parties and USFWS, and review additional issues as the landscape context changes. As such, this Plan should be viewed as flexible and dynamic, subject to review and revisions as new information becomes available.

Finally, this Plan is intended as the beginning of a cooperative effort between private landowners and state and federal agencies to conserve Greater Sage-Grouse and their habitats in Northern Eagle and Southern Routt counties. Voluntary participation by the private landowners is crucial for successful implementation of this Plan. Resource agencies will participate as funds and staff time allow. We believe that the partnerships developed throughout the conservation planning process will positively affect sage-grouse and their habitats.

I. STATUS UPDATE

The United States Fish and Wildlife Service (USFWS) has received multiple petitions to list the Greater Sage-Grouse as threatened or endangered. On April 21, 2004 the USFWS published a "90-Day Finding For Petitions To List the Greater Sage-Grouse as Threatened or Endangered" in the Federal Register (69 FR 21484). In this finding, the USFWS determined that substantial biological information exists to warrant a more in-depth examination of the status of Greater Sage-Grouse and are in the process of a full status review. A final 12-month petition finding is expected early in 2005.

Region 2 of the U.S. Forest Service updated the Regional Forester's Sensitive Species List in November 2003. Greater Sage-Grouse are now on the Region 2 Sensitive Species List and by U.S. Forest Service Policy must be evaluated and impacts to the species or its habitat must be considered in any decision that could affect a sensitive species. The Forest Service is required to conduct these evaluations and could use mitigations similar to the conservation actions in this Plan to meet the policy of conserving sensitive species. In addition, The Greater Sage-Grouse is a BLM Sensitive Species. The BLM is therefore required to consider the impacts to the species or its habitat in any decision that could affect the Greater Sage-Grouse. Finally, the Greater Sage-Grouse is listed as a Species of Special Concern by the Colorado Division of Wildlife.

II. INTRODUCTION

A. Purpose

This document (the Plan) establishes a process and a framework that will guide management efforts directed at improving sage-grouse habitat and increasing numbers of Greater Sage-Grouse (sage-grouse) in the Northern Eagle/Southern Routt County area. The Plan's components include the Work Group's guiding principles, descriptions of the environment of Northern Eagle and Southern Routt counties, a section on biology of Greater Sage-Grouse and their habitat requirements, the conservation strategy developed by the Work Group, and an outline of conservation actions and an implementation schedule.

The purpose of the Plan is to provide for coordinated management across jurisdictional/ownership boundaries and to develop the wide community support that is necessary to assure the survival and increase in numbers of Greater Sage-Grouse. Designed to be dynamic, the Plan will be flexible enough to include new information and issues, as well as results from previous conservation efforts. It is also designed to answer questions and collect data necessary for future resource management decisions.

B. Guiding principles

- Involve the public in the planning and decision process.
- Maintain an atmosphere of cooperation and participation among public land and wildlife managers, private landowners, and other participants while respecting individual views and values.
- Implement conservation actions in a way that meets the needs of Greater Sage-Grouse while also considering and encouraging the maintenance of a stable, productive, and profitable agricultural base in Eagle and Routt counties.
- Make every effort to seek efficiency and integration of efforts, especially between agencies, in the implementation of conservation actions.
- Participation in Plan implementation and Work Group activities is strictly voluntary.

C. Process

In September 1998 two public meetings were held, one in Gypsum and one in Yampa, to inform the public about the status of the Greater Sage-Grouse and solicit interest in preparing a local conservation plan for sage-grouse in northern Eagle and southern Routt counties. Following the group decision to develop a Conservation Plan, every effort was made to identify and invite all potential stakeholders to participate in the process. A mailing list was developed and meeting announcements distributed to inform interested parties of Work Group meetings.

From October 1998 – May 2000 the Work Group identified the multiple issues that might have a detrimental effect on sage-grouse or their habitats. The Work Group defined the area to which the Plan would apply and developed a draft conservation assessment. The Work Group also began developing population and habitat objectives as well as gathering example conservation actions relating to the various issues affecting sage-grouse in the area. By summer 2000 participation had dwindled and the Work Group stopped meeting.

In April 2003, the Work Group reconvened to determine if there was interest in finalizing a Conservation Plan. All parties agreed to work together to finalize a Plan. The Work Group further refined the list of issues affecting sage-grouse in the area and worked through consensus to develop a Conservation Strategy. A facilitator was hired to conduct the meetings and to help build consensus. This person had no vested interest in the outcome of the Plan and was there to build trust among the stakeholders and insure that all stakeholders had equal input into the Plan. The process was based on the recognition of mutual benefits, which were expressed in the goals, objectives, and actions. The Work Group agreed to use a four step process in designing the Conservation Strategy: #1: Issues were discussed and Conservation Actions proposed at a monthly meeting of the Work Group. #2: At each monthly meeting, the Work Group reviewed and modified draft Conservation Actions. #3: The modifications were mailed out to everyone on the mailing list to review. #4: At the subsequent meeting the Conservation Actions were

adopted. A tentative schedule was developed to discuss the different issues and the Work Group made every effort to invite key stakeholders for specific issues of interest. For example, recreation groups were contacted prior to the meeting in which conservation actions relating to recreation were developed. The same was done for issues including power lines, land use changes and development, reservoir development, grazing and predation. Meeting notices and summaries were mailed to all interested parties throughout the process. Although every stakeholder who expressed an interest was included in the mailing list, many of the interested parties did not attend the meetings.

III. THE NORTHERN EAGLE/SOUTHERN ROUTT ENVIRONMENT

A. Area Boundary

The Work Group considered possible boundaries for the Greater Sage-Grouse population that historically and presently occurs in Northern Eagle and southern Routt counties. Since the sage-grouse population south of the Eagle-Colorado Rivers has apparently been extirpated, the work group decided to focus north of the Eagle River. Delineation of a boundary for the area was based on known historic use sites and sage-grouse observations, as well as the present potential of the remaining sagebrush-dominated habitats. Substantial areas with rural dwellings and town sites as well as agricultural areas, especially hay fields, are included within the boundary. Further, the area within the boundary includes large tracts of pinyon/juniper forests and high elevation (>9400 ft) sites that were not and will not be sage-grouse habitat. While it was necessary to include all areas with potential for habitat development to maintain and enhance the sage-grouse population, no inferences on future changes in present land uses are inferred by the boundary delineated. Participation in this Plan by landowners within or adjacent to the boundary is entirely voluntary.

The Northern Eagle/Southern Routt plan area (Fig. 1) is bounded on the south by the Eagle River from the U.S. Forest boundary 2 miles west of Edwards west to the Eagle/Garfield County line; then north to the U.S. Forest boundary; then east and north along the Forest boundary into Routt County north to the section line between Sections 9 and 16 (T3N, R86W); then east about 1/2 mile north of Phippsburg to the Forest boundary; then south and east to the Routt/Grand County boundary; then west of the county line south (and following the Forest boundary starting 1 mile northwest of Muddy Pass) to the Eagle River west of Edwards.

B. Description of Eagle and Colorado Valleys (Northern Eagle County)

The Eagle and Colorado River valleys are characterized by fairly rugged mountainous terrain cut by numerous canyons. Castle Peak is the highest point in the area between the rivers, at 11,275 feet. The lowest elevation is at the confluence of the Colorado and Eagle rivers at Dotsero, 6,160 feet. Major tributaries to the Eagle River within the Plan boundary are Alkali, Milk, Eby, and Cottonwood creeks. The major tributaries of the Colorado River within the Plan area are Derby, Cabin, Sunnyside, Big Alkali, and Rock creeks, and the Piney River. The upper portion of Egeria Creek, a tributary of Rock Creek, is not included in this discussion because it is more closely related physiographically and ecologically to the upper Yampa Valley.

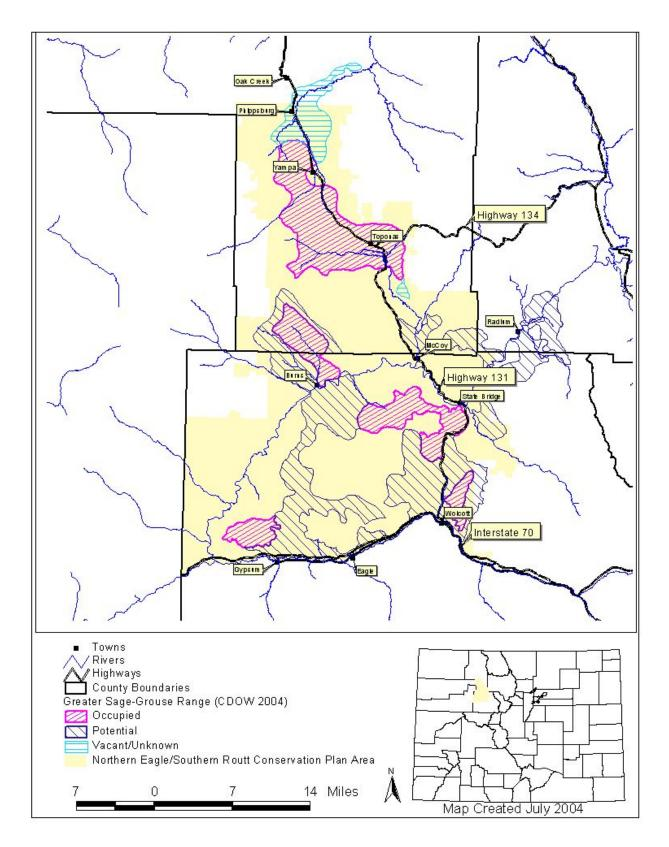


Figure 1. Northern Eagle/Southern Routt Greater Sage-Grouse Conservation Plan Area.

The dominant vegetation type north of the Eagle River is a sagebrush-grassland mixed-shrub rangeland. This type is composed of sagebrush, serviceberry, mountain mahogany, chokecherry, and Gambel's oak. The next two prominent types, by acreage, are pinyon-juniper woodlands and sagebrush rangelands. Other vegetation types found at higher elevations toward Castle Peak and Greenhorn Mountain are Gambel's oak, aspen, coniferous forest and combinations of all of the above. Irrigated hay meadows are primarily along the Eagle River, with smaller areas along its tributaries.

To the north in the Colorado River Valley, the pinyon-juniper acreage exceeds other types, closely followed by sagebrush-grassland and other mixed-shrub rangelands which include sagebrush, serviceberry, Gambel's oak and other shrubs. Aspen and coniferous forests cover the higher elevations of Castle Peak, Wolcott Divide, and King, Black, Greenhorn, and Pisgah mountains.

Precipitation varies by elevation. Average annual precipitation ranges from less than 12 inches at Gypsum to over 30 inches around Castle Peak (Colorado Average Annual Precipitation Map 1951-1980). Typical sagebrush-grass communities receive 12-20 inches annually.

Land use in both valleys historically centered on livestock ranching. This has changed rapidly in the last 30 years in the Eagle River Valley, due to the development of ski resorts in the upper Eagle River Valley and the subsequent construction of Interstate 70 through the valley. Few ranches in the Eagle River Valley derive the majority of their income from livestock operations. The Colorado River Valley has not experienced the same extent of change, probably because of poor roads and geographic isolation. Subdivision of ranches for residential and second-home development will increase as the Eagle Valley reaches "build out" and becomes increasingly expensive. The ratio of public (mostly BLM) to private land in both valleys is 2:1 (Fig 2-3). Much of the private land is contained in four fairly large parcels in the Greenhorn Mountain, Derby Creek, Sunnyside Creek, and Willow Creek/Wolcott Divide/Piney River areas.

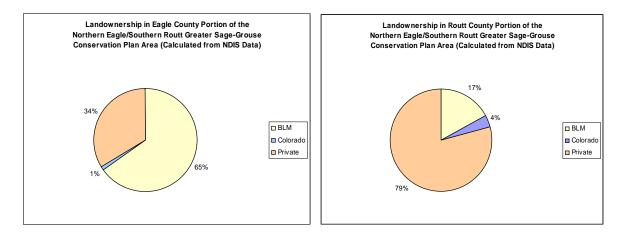


Figure 2. Percentage of public and private land in Northern Eagle/Southern Routt Greater Sage-Grouse Conservation Plan Area.

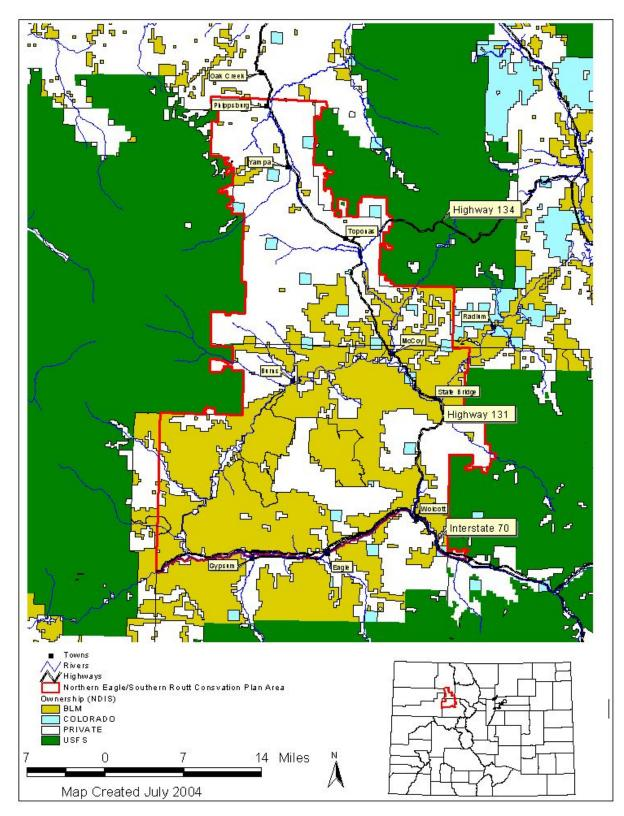


Figure 3. Landownership pattern in northern Eagle and southern Routt Counties.

C. Description of Upper Yampa Valley Area (Southern Routt County)

In contrast to the Eagle and Colorado River valleys, the Upper Yampa Valley south of Phippsburg and including Egeria Park (part of the Colorado River drainage) is relatively flat, with rolling hills and low mesa terrain. Elevations range from 7,424 feet at Phippsburg to 8,247 feet at Toponas, which is in the upper Egeria Creek drainage that flows into Rock Creek and the Colorado River. The drainage divide between the Colorado and Yampa rivers lies between Yampa and Toponas. The White River Plateau (Flat Tops) and the northern Gore Range form the western and eastern sides of the valley respectively. King Mountain, Red Dirt Pass, and Egeria and Rock Creek canyons separate the upper Yampa from the Colorado River Valley. Elevations in the surrounding mountains rise to 12,172 feet at Dome Peak to the west, 9,872 at Green Ridge to the east, and to the south, King Mountain at 10,094 feet.

Sagebrush-grass rangelands comprise the largest proportion of the vegetation in southern Routt County area within the conservation plan boundary. Aspen dominate at higher elevations (above approximately 8,500 ft., depending upon slope and aspect) around the western, southern, and eastern margins of the area. At higher elevations, coniferous forests dominate. There is virtually no pinyon-juniper present in this part of the conservation plan area, and considerably less of the mountain shrub type (oak, serviceberry, etc.) than in the Colorado and Eagle River valleys. This is most likely due to the higher elevation, gentle relief and cooler climate in the upper Yampa/upper Egeria Creek areas. Also, there is considerably more acreage in the Yampa Valley devoted to irrigated crops, primarily grass and alfalfa hay, than in Eagle County.

Annual precipitation varies from 12-16 inches in the lowest valley floor to over 50 inches in the Flat Tops to the west. King Mountain and higher areas of the Gore Range receive over 30 inches. Most of the sagebrush vegetation type probably receives at least 16-25 inches per year, depending upon elevation. This contrasts with the Colorado and Eagle valleys, where most of the sagebrush-grass type probably receives 12-20 inches annually.

Like the Colorado and Eagle River valleys, land use in the Toponas-Phippsburg areas historically centered on livestock ranching. Unlike the Eagle River Valley, ranching remains viable in this area. Earlier in the century there was more farming, including crops such as lettuce. The towns of Phippsburg, Toponas, and Yampa are small and have grown relatively little, if at all in recent years, although new residences are beginning to appear in the area. These towns are relatively close (40 miles or less) to Steamboat Springs and the tourist/resort economy found there. Therefore, there is potential for increased development in the area as a "bedroom community" as the cost of living rises in Steamboat Springs. In addition, the area is a gateway to the Flat Tops and is experiencing increasing pressure from second home development. The relative isolation of the upper Yampa, harsh winters, and relatively poor highway access (compared to I-70 in the Eagle River Valley; Colorado Highways 131 & 134 are not high-speed roads) may have a somewhat dampening effect on this potential. The vast majority (80%) of sage-grouse habitat in the upper Yampa/Egeria area is privately owned; there are small isolated tracts of BLM surrounded by private land (Fig. 2-3).

IV. SPECIES DESCRIPTION, DISTRIBUTION, AND POPULATION MONITORING

A. Species Description

Greater Sage-Grouse (*Centrocercus urophasianus*) are large (2.4 - 7.2 lbs.) brown/gray chickenlike birds with conspicuous black (belly, underthroat) and white (breast of males, undertail coverts) markings. They are brown/gray above, barred with black, with rounded brown wings with some black barring. Males during the breeding season (March-May) have conspicuous neck plumes, white upper breast with yellow-green air sacs, and prominent long spiked tail feathers. Both sexes have yellow-green eye combs, which are less prominent in females, and a fringe of pectinations along the toes that are most noticeable in winter and early spring. Males weigh from 3.5 to 7.2 lbs., while females weigh from 2.4 to 4.0 lbs.



Figure 4. Distribution of sage-grouse in North America (Schroeder et. al. 2004).

B. Sage-grouse Distribution

Greater Sage-Grouse are restricted to sagebrush rangelands in western North America and occur nowhere else in the world (Fig. 4). Their distribution and abundance have markedly decreased and the species has been extirpated from at least five states and one province, and their long-term existence in at least six states and two provinces is uncertain. This uncertainty has resulted in public discussion of classifying Greater Sage-Grouse as a federally threatened or endangered species.

Greater Sage-Grouse are known to occur in 6 populations in scattered localities in northwest Colorado (Fig. 5). The largest area of contiguous distribution and, consequently, population size of this species is in Moffat and western Routt counties. Greater Sage-Grouse in Colorado occur roughly north of the Colorado River from the Utah state line up to Dotsero, and north of the Eagle River. Further up the Colorado River, populations exist in Middle Park, along with North Park in the North Platte River drainage. By county, populations are found in western Garfield and Rio Blanco counties (Roan Plateau/Piceance Creek), Moffat County, western and southern Routt County, Jackson County, Grand County (Radium, Kremmling, and Granby areas) and northern Eagle County. The Northern Eagle/Southern Routt population in Moffat, Rio Blanco and western Routt counties, and probably with the larger population to the east. Sage-grouse are still present in the Radium area between State Bridge and Kremmling.

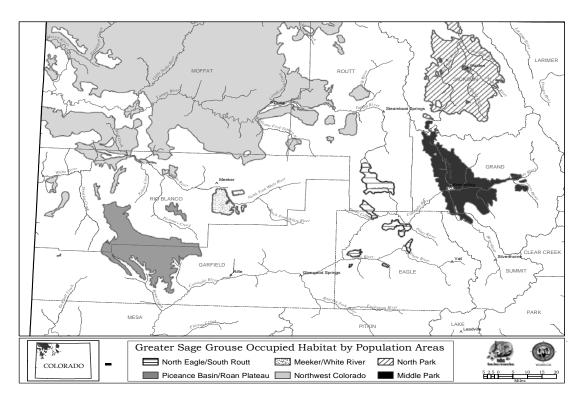


Figure 5. Greater Sage-Grouse distribution in Colorado.

C. Population Monitoring

Counts of male sage-grouse on leks provide managers with an estimate of minimum population size. Harvest information across western North America indicates that there are about 2 females for each male in the spring population. Thus, if the number of males is known it is possible to calculate a minimum population size. It is important to recognize that a count will never represent all males in the population and that any calculated population estimate will be lower than the actual population size.

Area and District personnel of the CDOW were requested, starting in the 1950's, to document sage-grouse presence and general trend within specific areas of western Colorado. Thus, locations of active leks and counts of males on leks were recorded. Generally, only accessible leks were counted and intensive searches for new or relocated leks were not made because of personnel and equipment priorities. Searches and counts were sporadic, as firm procedures were not in place. Counts of male sage-grouse on leks were initiated in 1978 under existing protocols (3 counts/spring). These counts were conducted 1983 through 1993 (though gaps exist for some years) and were intensified in 1998. (See graph, Fig. 6). See Appendix E and Appendix F for more detailed information on lek count data.

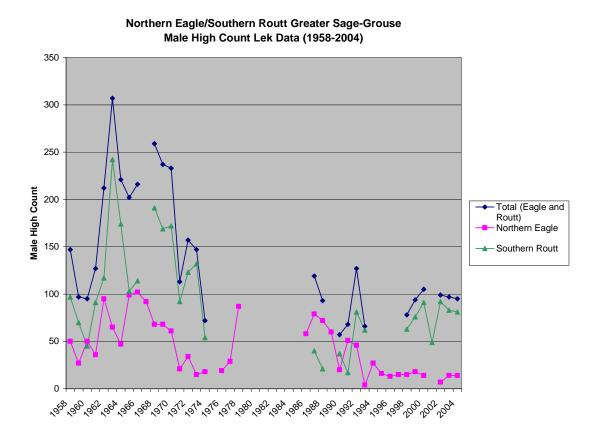


Figure 6. Northern Eagle/Southern Routt Greater Sage-Grouse male high count lek data 1958-2004.

The current population index for sage-grouse in the Northern Eagle/Southern Routt area is somewhere between 304 and 489 birds, based on spring 2004 lek high counts totaling 95 males. This total was derived by using an index derived from Walsh et al. 2004. The number of males is indexed using 3 factors: 1) male lek attendance; 2) fraction of leks counted; and 3) number of females is assumed to be 2.2 twice the number of males (female:male ratio = 2.2 to 1). For more details, see Appendix G.

In 1991, the CDOW initiated a study of sage-grouse in northern Eagle County and southern Routt County. Seven male and two female sage-grouse were trapped, banded and fitted with radio transmitters at three leks, two in Eagle County and one in Routt County. The most significant finding of this study was that two grouse trapped in the Sunnyside Creek area of Eagle County moved north, one to a plateau southwest of Yampa, the other near Lone Spring Butte. Five of the nine radioed birds were depredated the year they were captured (1991). Coyote and Great-Horned Owl accounted for one each of the five losses, with raptors the likely cause of the others. More details and recommendations of this study are contained in Appendix D.

V. LIFE HISTORY AND HABITAT REQUIREMENTS

A. Introduction

Greater Sage-Grouse use extensive landscapes throughout the year and can move great distances or can have annual migratory patterns (Beck 1975, Wallestad 1975, Hulet 1983, Berry and Eng 1985, Connelly et al. 1988, Wakkinen 1990, Fischer 1994). Sage-grouse are wide ranging because they require a diversity of habitats seasonally (Connelly et al. 2000), and have specialized dietary requirements (see Schroeder et al. 1999 for numerous citations). Greater Sage-Grouse may use small portions of many different landscape types during different life stages (Connelly et al. 2000) or movements between small seasonal ranges may be extensive. Habitat requirements may differ by season (Connelly et al. 2000). Connelly et al. (2000) segregated habitat requirement into 4 seasons, breeding habitat, summer-late brood-rearing, fall habitat, and winter habitat. In some situations, fall and summer-late brood-rearing habitats are indistinguishable, but this depends on the population movements and habitat availability. Breeding habitat includes lekking, prelaying, nesting, and early brood-rearing habitat. Summerlate brood-rearing habitat includes male, unsuccessful female and brood habitat. Fall habitat is essentially "transition" range from late-summer to winter and can include a variety of habitats. These include habitats used by males and females with and without broods. Winter habitat is used by segregated flocks of males and females (Beck 1977). Management of Greater Sage-Grouse habitats should include all habitat types necessary for fulfillment of life history needs.

B. Breeding Habitat

Strutting Grounds

In the spring, Greater Sage-Grouse gather on traditional breeding areas commonly referred to as "strutting grounds," but are more generally referred to as "leks" (Patterson 1952, Gill 1965). In Colorado, this occurs from mid-March through early June depending on elevation (Rogers 1964).

Lek sites can be very traditional and sage-grouse can display in the very same location from year to year. Some Northwest Colorado leks are known to have been in use since the 1950's (Rogers 1964). Leks are usually located in small open areas adjacent to stands of sagebrush with canopy cover of 20% or greater (Klott and Lindzey 1989). Openings may be natural or human created, including but not limited to small burns, drill pads and roads (Connelly et al. 1981, Gates 1985).

Males establish territories on leks in early March, but the timing varies annually 1-2 weeks and depends on weather condition and snow melt. Males assemble on the leks approximately one hour before dawn, and strut until approximately one hour after sunrise each day for about six weeks (Scott 1942, Lumsden 1968, Wiley 1973a, Wiley 1973b, Hartzler 1972, Eng 1963, Gibson and Bradbury 1985, and Gibson et al. 1991). The Greater Sage-Grouse mating system is polygamous (one male mates with several females). Most females visiting the lek are bred by a few males occupying the most advantageous sites near the center of the lek (Scott 1942, Lumsden 1968, Wiley 1973b, Hartzler and Jenni 1988). Most females arrive on leks after the males each morning and depart while the males are still displaying. When a hen is ready to mate she invites copulation by spreading her wings and crouching on the lek (Scott 1942, Hartzler 1972, Wiley 1978, Boyce 1990).

Superficially, lek sites do not appear limiting (Schroeder et al. 1999) in Northern Eagle/Southern Routt, but solitude, escape cover, and quality sagebrush (Patterson 1952, Gill 1965, Connelly et al. 1988, Connelly et al. 2000) may be limiting in areas. The amount of land needed for males to strut can vary greatly. Sites chosen for display are typically close to sagebrush > 6 inches tall with canopy cover >20% (Wallestad and Schadweiler 1974). Usually leks are located in the vicinity of nesting habitat (Wakkinen et al. 1992) and are in areas intersected by high female traffic (Bradbury and Gibson 1983, Bradbury et al. 1986, Gibson et al. 1990, Gibson 1992, 1996). These sagebrush areas are used for feeding, roosting and escape from inclement weather and predators. Lek sites are usually flat to gently sloping areas of <15% slope in broad valleys or on ridges (Hanna 1936, Patterson 1952, Hartzler 1972, Giezentanner and Clark 1974, Wallestad 1975, Dingman 1980, Autenrieth 1981, Klott and Lindzey 1989). Lek sites have good visibility and low vegetation structure (Tate et al. 1979, Connelly et al. 1981, Gates 1985) for predator detection and acoustical qualities so sounds of breeding displays will carry (Patterson 1952, Hjorth 1970, Hartzler 1972, Wiley 1973b, 1974, Bergerud 1988, Phillips 1990). The absence of taller shrubs/trees or other obstructions appears to be important for continued use of these sites by displaying male Greater Sage-Grouse. Daytime movements of adult males during the breeding season range between 0.2 and 0.9 mi. from leks, with a maximum cruising radius of 0.9 to 1.2 mi. (Wallestad and Schladweiler 1974). Males are usually found roosting in sagebrush stands with canopy cover of 20-30% (Wallestad and Schladweiler 1974).

Prelaying Habitat

Connelly et al. (2000) recommended that breeding habitat should include prelaying habitat. Little is known or understood about prelaying habitat. It has been suggested that prelaying habitats should provide a diversity of vegetation to meet the nutritional needs of females during the egg development period. For prelaying females in Oregon, Barnett and Crawford (1994) suggest that the habitats should contain a diversity of forbs that are rich in calcium, phosphorous and protein.



Nesting Habitat

Greater Sage-Grouse prefer to nest under tall sagebrush plants (11 - 31 inches) (Connelly et al. 2000). Petersen (1980) found in North Park Colorado that nest bushes averaged approximately 20 ininces In Moffat County this value is slightly higher and ranges from 30 - 32 inches (Hausleitner 2003). Often, the actual nest bush is taller than the surrounding sagebrush plants (Keister and Willis 1986, Wakkinen 1990, Apa 1998). In Moffat County, the nest bush was nearly 10 inches taller than surrounding shrubs. The canopy cover of sagebrush around the nest ranges from 15 - 38% (Patterson 1952, Gill 1965, Gray 1967, Wallestad and Pyrah 1974, Connelly et al. 1991, Keister and Willis 1986, Wakkinen 1990, Apa 1998, Connelly et al. 2000). Measurements in Moffat County are similar and sagebrush canopy cover averages approximately 27% (Hausleitner 2003).

Nests are not uniformly distributed within nesting habitat (Bradbury et al. 1989a, Wakkinen et al. 1992) although some research indicates that 70-80% of all nests often occur within 2 miles of an active lek (Bradbury et al. 1989a, Wakkinen et al. 1992). This number may vary depending upon an active lek or lek of capture measurement and by area. From 2001-2002 in Moffat County, 169 female grouse were captured and radio-tagged. Female movements were more extensive than those earlier reported with 46% ($\underline{n} = 78/169$) of the radio-tagged females nesting within 1.8 miles of the lek of capture. Seventy six percent ($\underline{n} = 128/169$) nested within 4 miles and 88% (n = 148/169) nested within 5.8 miles of the lek of capture (Hausleitner 2003, A. D. Apa unpublished data). In Moffat County, female grouse have been documented moving as far as 15-20 miles from the lek site (assumed to be the lek upon which they bred). Good quality nesting habitat consists of live sagebrush of sufficient canopy cover, with substantial grasses and forbs in the understory (Connelly et al. 2000). Few herbaceous plants are growing in April when nesting

begins, so residual herbaceous cover from the previous growing season is important for nest success in most areas (Connelly et al. 2000), although the level of herbaceous cover depends largely on the potential of the sagebrush community (Connelly et al. 2000). Local woody and herbaceous requirements need to be developed that are reasonable and ecologically defensible (Connelly et al. 2000).

Nearly all sage-grouse nests are located beneath sagebrush plants (Patterson 1952, Gill 1965, Gray 1967, Wallestad and Pyrah 1974) and sage-grouse nesting under sagebrush plants have greater nest success than those that nest under plants other than sagebrush (Connelly et al. 1991). Herbaceous vegetation is also an important component at sage-grouse nest sites. (Connelly et al. 2000). Grass heights are variable and have been measured across the west and range from 5-13 inches (Connelly et al. 2000). In addition, grass cover measurements are also variable and range from 4-51% cover. These measurements are also similar to Moffat County data. Hausleitner (2003) reported grass heights at nests ranging from 5-6 inches and grass cover averaged approximately 4% while forb cover averaged about 7% (Hausleitner 2003)

Clutch size ranges from 6 to 10 eggs with 7 to 9 being the most common (Wallestad and Pyrah 1974, Connelly et al. 1993, Gregg et al. 1994, Schroeder 1997). In Moffat County, clutch size is typical and ranges from 5.7 eggs for yearling females to 7.0 eggs for adult females (overall average was 6.7 eggs) (Hausleitner 2003). Incubation does not start until the last egg is laid and eggs are incubated 27 to 28 days (Patterson 1952). Greater Sage-Grouse have one of the lowest nest success rates of all the upland game bird species (Schroeder 1997). Reported nest success rates vary from 63% in Montana to 10% in Oregon (Drut 1994, Connelly et al. 2000). In Moffat County, nest success in 2001-02 ranged from 45% - 60% (Hausleitner 2003, A. D. Apa unpublished data). Greater Sage-Grouse nest abandonment is not uncommon if the hen is disturbed. While re-nesting is infrequent, it does occur (Patterson 1952, Eng 1963, Hulet 1983, Connelly et al. 1991). Clutch size of re-nesting attempts varies from 4 to 7 eggs (Schroeder 1997). Hatching begins around mid-May and usually ends by July. Most eggs hatch in June, with a peak between June 10 and June 20. In Moffat County the mean clutch initiation date was 26 April in 2001 and 21 April for 2002 (Hausleitner 2003).

Early Brood-rearing

Early brood-rearing habitat is generally found relatively close to nest sites (Connelly et al. 2000), but individual females with broods may move large distances (Connelly 1982, Gates 1983). Early brood-rearing habitat is typically characterized by sagebrush stands with 10-25% canopy cover (Martin 1970, Wallestad 1971) with herbaceous understories that exceed 15% cover (Sveum et al. 1998a, Lyon 2000). In Moffat County, sagebrush stands average about 11% canopy cover with herbaceous understories averaging about 14% (Hausleitner 2003). High plant species diversity (richness) is also a typical characteristic (Dunn and Braun 1986, Klott and Lindzey 1990, Drut et al. 1994a, Apa 1998). Sagebrush heights ranged from 6 to 18 inches in Montana (Sveum et al. 1998b, Lyon 2000) and about 23 inches in Moffat County (Hausleitner 2003). Adjacent shrub areas of 20-25% canopy cover are preferred for escape and roosting (Wallestad 1971, Dunn and Braun 1986), but night roosting sites in Moffat County had only 4% sagebrush canopy cover and were only 20 inches tall.

In early summer, the size of the area used appears to depend on the interspersion of sagebrush types that provide an adequate amount of food and cover. Females and broods can select riparian habitats in the sagebrush type that have abundant forbs and moisture (Gill 1965, Klebenow 1969, Savage 1969, Connelly and Markham 1983, Gates 1983, Connelly et al. 1988, Fischer et al. 1996b). Hens with broods remain in sagebrush uplands as long as the vegetation remains succulent, but move to wet meadows as vegetation desiccates (Fischer et al. 1996b). Hens with broods use these areas from mid-May to September. Depending on precipitation and topography, some broods may stay in sagebrush/grass communities all summer while others shift to lower areas (riparian areas, hay meadows or alfalfa fields) as upland plant communities desiccate (Wallestad 1975).

C. Summer - Late Brood-rearing Habitats

As sagebrush communities begin to dry out and many forbs complete their life-cycle, sagegrouse typically respond by moving to a variety of more appropriate habitats (Patterson 1952). Sage-grouse can begin movements in late-June and early July (Gill 1965, Klebenow 1969, Savage 1969, Connelly and Markham 1983, Gates 1983, Connelly et al. 1988, Fischer et al. 1996b). By late summer and into the early fall sage-grouse with broods and unsuccessful hens, and groups of males become more social and flocks are more concentrated (Patterson 1952). Late brood-rearing habitat is likely limited in most of Eagle County due to drier conditions.

From mid-September into November, Greater Sage-Grouse prefer areas with more dense sagebrush (>15% canopy cover) and late green succulent forbs before moving to early transitional winter range where sexual segregation of flocks becomes notable (Wallestad 1975, Beck 1977, Connelly et al. 1988). During periods of heavy snow cover in late fall and early winter, use of mountain and Wyoming big sagebrush stands is extensive.

D. Winter

Seasonal movements by Greater Sage-Grouse can be modified by local weather conditions. Greater Sage-Grouse winter range in Northwest Colorado varies according to snowfall, wind conditions, and suitable habitat (Rogers 1964). Greater Sage-Grouse may travel short distances or many miles between seasonal ranges. Movements in fall and early winter (September-December) can be extensive with some movements exceeding 20 miles. In North Park, Colorado, Schoenberg (1982) documented female Greater Sage-Grouse moving more than 18 miles from winter to nesting areas. Winter movements and winter range use in Northwest Colorado have not been extensively studied and were poorly understood until recently. General seasonal movements were identified in a portion of Northwest Colorado. Hausleitner (2003) found that female Greater Sage-Grouse moved an average of 6 miles from nesting areas to winter sites. The range of movements was extensive and some female grouse moved as little as less than ½ mile to over 19 miles from nesting areas to winter habitat. The extent of movement varies with severity of winter weather, topography, and vegetation cover.

Winter habitat use depends upon snow depth and availability of sagebrush, which is used almost exclusively for both food and cover. Although no specific research has been conducted on habitat characteristics or food habitats of Greater Sage-Grouse in Northern Eagle/Southern Routt,

information collected in other parts of Colorado and throughout their range can be helpful. Sites used are typically characterized by canopy cover greater than 25% and sagebrush greater than 12 - 16 inches tall (Schoenberg 1982) associated with drainages, ridges, or southwest aspects with slopes less than 15% (Gill 1965, Wallestad 1975, Beck 1977, Robertson 1991). In Colorado, Greater Sage-Grouse have been documented using as little as 10% of available sagebrush habitat in severe winter conditions (Beck 1977, Hupp and Braun 1989 (for Gunnison Sage-Grouse)). When snow is more than 12 inches deep and covers over 80% of the winter range, Greater Sage-Grouse have been shown in Idaho to rely on sagebrush greater than 16 inches in height in valleys for foraging (Robertson 1991). Lower flat areas and shorter sagebrush along ridge tops provide roosting areas.

During extreme winter conditions, Greater Sage-Grouse will spend nights and portions of the day (when not foraging) burrowed into "snow roosts." Sage-grouse dig snow roosts by scratching with their feet or using wing movements when the snow has the proper texture.

Flock size in winter is variable (15-100+ birds), with flocks frequently being unisexual (Beck 1977, Hupp 1987). Many, but not all, flocks of Greater Sage-Grouse males can over-winter in the vicinity of their strutting grounds and by March are usually within 2-3 miles of breeding areas used the previous year. These movements depend on whether or not the population is non-migratory or 1 or 2-stage migratory (Connelly et al. 2000). Connelly et al. (2000) define three types of sage grouse populations based on seasonal movements: 1) non-migratory, grouse do not make long-distance movements (i.e., >10 km one way) between or among seasonal ranges; 2) one-stage migratory, grouse move between 2 distinct seasonal ranges; and 3) 2-stage migratory, grouse move among 3 distinct seasonal ranges.

		2000, 110	lusiennei 2003).			
CONNELLY ET AL. 2000 GUIDELINES	Breeding (April	– June)	Brood-rearing (June – August) Winter		er ^e	
	Height	Canopy	Height	Canopy	Height	Canopy
MESIC SITES ^a :						
-sagebrush	15.7-31.5 inches (40-80 cm)	15-25%	15.7-31.5 inches (40-80 cm)	10-25%	9.8-13.8 inches (25-35 cm)	10-30%
-grasses and forbs	>7.1 ^c inches (>18 cm)	≥25% ^d	variable	>15%	N/A	N/A
ARID SITES ^a : -sagebrush	11.8-31.5 inches (30-80 cm)	15-25%	15.7-31.5 inches (40-80 cm)	10-25%	9.8-13.8 inches (25-35 cm)	10-30%
-grasses and forbs	>7.1 ^{cf}	<u>≥</u> 15%	variable	>15%	N/A	N/A
% Area ^b	>80		>40	1	>80)

 Table 1. Characteristics of sagebrush rangeland needed for productive Greater Sage-Grouse habitat (after Connelly et al. 2000, Hausleitner 2003).

^a Mesic and arid sites should be defined on a local basis; annual precipitation, herbaceous understory, and soils should be considered (Tisdale and Hironaka 1981, Hironaka et al. 1983).

^b Percentage of seasonal habitat needed with indicated conditions.

^c Measured as "droop height"; the highest naturally growing portion of the plant.

^d Coverage should exceed 15% for perennial grasses and 10% for forbs; values should be substantially greater if most sagebrush has a growth form that provides little lateral cover (Schroeder 1995).

^e Values for height and canopy coverage are for shrubs exposed above snow.

^f Specific to nest sites.

		Table	e 1 Continued:				
MOFFAT COUNTY DATA (Hausleitner 2003)	Breeding (April	l – June)	Brood-rearing (June – August)		e) Brood-rearing (June – August) Winter ^e		nter ^e
	Height	Canopy	Height	Canopy	Height	Canopy	
MESIC SITES ^a (Danforth Hills) - <i>sagebrush</i> (nest and brood sites)	31.1 inch (79 cm) avg. nest bush height	26% (nest sites)	22.9 inch (58 cm) height at brood sites	10.6% at brood sites	No Winter Data	No Winter Data	
- <i>sagebrush</i> (random sites)	22.9 inch (58 cm) avg. random sagebrush height	32% (random sites)	17.3 inch (44 cm) height at random sites	14% at random sites			
<i>-grasses and forbs</i> (nest and brood sites)	5.9-7.1 inch (15-18 cm) avg. grass height at nests	3.7% grass 7.7% forbs 11.4% total canopy at nest sites	 8.0 inch (20.3 cm) grass height, 4.4 inch (11.2 cm) forb height at brood sites 	6.5% grass 8.0% forb 14.5% total canopy at brood sites	No Winter Data	No Winter Data	
-grasses and forbs (random sites)	7.3 inch (18.6 cm) avg. grass height at random sites	7.9% grass8.1% forbs16.0% total canopy at random sites	6.7 inch (17.1 cm) grass height,3.2 inch (8.2 cm) forb height at random sites	5.9% grass 3.8% forb 9.7% total canopy at random sites			

		Table 1 C	ontinued:			
MOFFAT COUNTY DATA (Hausleitner 2003)	Breeding (April – June)		Brood-rearing (June – August)		Winter ^e	
	Height	Canopy	Height	Canopy	Height	Canopy
ARID SITES ^a						
(Axial Basin)						
- <i>sagebrush</i> (nest and brood sites)	31.1 inch (79 cm) avg. nest bush height	26% at nest sites	As for mesic sites above	As for mesic sites above	No Winter Data	No Winter Data
- <i>sagebrush</i> (random sites)	17.7 inch (45 cm) avg. random sagebrush height	23% at random sites				
- <i>grasses and forbs</i> (nest and brood sites)	5.9-7.1 inch (15-18 cm) avg. grass height at nests	3.7% grass 7.7% forbs 11.4% total canopy at nest sites	As for mesic sites above	As for mesic sites above	No Winter Data	No Winter Data
- <i>grasses and forbs</i> (random sites)	5.1 inch (13 cm) grass heights at random sites	4.8% grass4.7% forbs9.5% total canopy at random sites				

E. Food Habits

Breeding Habitats

Yearlings/Adults/Juveniles

Food and cover are key factors related to chick and juvenile survival. During the first 3 weeks after hatching, insects (beetles, ants, grasshoppers) are the primary food of Greater Sage-Grouse chicks (Patterson 1952, Trueblood 1954, Klebenow and Gray 1968, Savage 1968, Peterson 1970, Johnson and Boyce 1990, Johnson and Boyce 1991, Drut et al. 1994b, Pyle and Crawford 1996, Fischer et al. 1996a). Diets of 4 to 8 week old chicks were found to have more plant material (approximately 70% of the diet), of which 15% was sagebrush (Peterson 1970). Succulent forbs are predominant in the diet until chicks exceed 3 months of age, at which time sagebrush becomes a major dietary component (Gill 1965, Klebenow 1969, Savage 1969, Connelly and Markham 1983, Gates 1983, Connelly et al. 1988, Fischer et al. 1996a).

Insects are consumed by adult sage-grouse although forbs and sagebrush provide the majority of the diet (Rasmussen and Griner 1938, Moos 1941, Knowlton and Thornely 1942, Patterson 1952, Leach and Hensley 1954). Fringed sagebrush is often a transitional food as sage-grouse shift from summer to winter diets. Highly used forbs include common dandelion, prickly lettuce, hawksbeard, salsify, milkvetch, sweet clover, balsamroot, lupine, Rocky Mountain bee plant, alfalfa, and globemallow (Girard 1937, Knowlton and Thornley 1942, Batterson and Morse 1948, Patterson 1952, Trueblood 1954, Leach and Browning 1958, Wallestad et al. 1975, Barnett and Crawford 1994). During the pre-egg laying period, hens select forbs that are generally higher in calcium and crude protein than sagebrush (Barnett and Crawford 1994).

Summer - Late Brood-rearing

Yearlings/Adults/Juveniles

Unlike many other game birds, Greater Sage-Grouse do not possess a muscular gizzard and therefore lack the ability to grind and digest seeds and only occasionally, by accident, consume grit (Griner 1939). With the exception of some insects in the summer, the year round diet of adult Greater Sage-Grouse consists of leafy vegetation (Wallestad 1975). The amount of forbs in adult Greater Sage-Grouse diets in summer varies with location.

Winter

Yearlings/Adults/Juveniles

Sagebrush is essential for survival throughout the year, but especially during the winter. Greater Sage-Grouse increase use of sagebrush in the fall after the first killing frost eliminates most forbs. The late-autumn through early spring diet of Greater Sage-Grouse is almost exclusively sagebrush (Girard 1937, Rasmussen and Griner 1938, Bean 1941, Batterson and Morse 1948, Patterson 1952, Leach and Hensley 1954, Barber 1968, Wallestad et al. 1975). Many species of sagebrush can be consumed and include big, low, silver, and fringed sagebrush (Remington and Braun 1985, Welch et al. 1988, 1991, Myers 1992).

Greater Sage-Grouse have been shown to select differing subspecies of sagebrush for their higher protein levels and lower concentrations of monoterpenes (Remington and Braun 1985,

Myers 1992). In fact, individual grouse have been shown to gain weight over the winter (Beck and Braun 1978, Remington and Braun 1988). In exceptionally harsh winters, fat reserves have been shown to decrease (Hupp and Braun 1989).

F. Survivorship and Life Span

The survival rate of Greater Sage-Grouse varies by year, sex, and age (Zablan 1993). It is generally believed, and there is reasonable evidence to suggest, that female Greater Sage-Grouse have higher survival rates than males (Swenson 1986). It is believed that this differing survival rate may be due to sexual dimorphism and the cryptic plumage of females and their more secretive nature versus more elaborate plumage and display activities of males (Schroeder et al. 1999). The annual survival rate for banded females in Colorado has been estimated at 55%. More specifically, the survival rate for yearling males was 52% and 38% for adult males (Zablan 1993). Survival rates from radio-marked females and males in Idaho has been estimated at 75% and 60%, respectively (Connelly et al. 1994). Wyoming estimated survival rate of banded females at 67% and 59% for males. (June 1963). From April 2001 – 2002, Hausleitner (2003) found that the annual survival rate for adult females was 65% and 71% for yearling females in Moffat County. From April 2002 – 2003, adult survival rate for adult females was 48% (this included females from the previous year) and 78% for yearling females (Hausleitner 2003). The survival rate of juveniles (between hatching and fall) is relatively unknown, although information is becoming available due to improved radio-telemetry technology. Survival of juveniles from hatch to fall has been estimated to be 38% in Wyoming (June 1963).

VI. POSSIBLE FACTORS CONTRIBUTING TO SAGE-GROUSE DECLINE

A wide variety of factors have been identified as potential causes for the decline of Greater Sage-Grouse in Colorado over the last 10-20 years. Colorado Division of Wildlife data shows a decline of about 80% statewide over the last 20 years. Incomplete data for the Northern Eagle/Southern Routt area are more difficult to interpret. It seems clear, however, that Eagle county sage-grouse numbers have declined and remain relatively low, while as of spring 2000, Southern Routt numbers were higher than they had been in the previous 15 years (based on counts of males on leks). 2003-2004 male sage-grouse lek count data are slightly lower, but remain high compared to counts in the 1980s.

Identifying possible factors that may be responsible for increases or decreases in sage-grouse numbers is easy; determining and assigning relative significance to them is far more difficult. Vegetation succession, weather, predation, habitat changes (amount and/or quality), fragmentation, land treatments, grazing practices, unknowns about grouse population cycles, etc. all have some effect, and the interactions between them confound attempts to point to cause and effect.

The following issues were identified by the Work Group in 1998 and 1999 as factors that could have contributed to the decline of the Greater Sage-Grouse or affect their habitat quantity or quality in the Northern Eagle/Southern Routt area. The list also includes issues that the Work Group participants felt were important to the local community and therefore warranted consideration in the development of the Plan.

- Vegetative Habitat more important in Eagle County drier conditions
- Poor habitat quality and quantity
- Lack of grasses and forb understory
- Condition of winter habitat
- Land Treatments too many in wrong places or too few in the right places
- Effects of land treatments on winter habitat
- Poor management of land treatments
- Fire suppression
- Land Use Planning/Mitigation
- Fragmentation
- Maintaining Agriculture
- Subdivision/Ranchette development, Changes in land uses
- Utilities, including power lines, pipelines
- Roads, highways
- Fence designs
- Loss of Topsoil and Productivity drier, steeper conditions in Eagle County
- Poor Nest and Brood Survival
- Timing, intensity and duration of livestock and/or big game grazing
- Weather/climatic factors
- Drought, hard winters, timing of snow/rain in spring and early summer (effect on brood survival)
- Predators (coyotes, ground squirrels, badgers, eagles and other raptors, crows, ravens, magpies)
- Scientific Lek Harassment
- Wildlife Impacts
- Conflicting Uses During Critical Biological Activity Periods
- Recognition of Private Landowners Rights
- Monitoring/Research
- Reservoirs
- Recreational Uses
- Hunting
- Disease and Body Parasites
- Local Business
- Illegal harvest of sage-grouse
- Incentives for Landowners availability of funding for habitat work
- Conflicts with management practices directed to benefit other wildlife species
- County Regulations
- County Participation concern about use of Plan by counties as regulatory tool

After the Work Group reconvened in April 2003, the above issues were consolidated into the following list of issues to develop conservation actions.

- Power Lines/Utilities
- Habitat Change
- Disease
- Pesticides
- Land Use Changes and Residential Development

- Reservoir Development and Other Water-Related Issues
- Recreation
- Predation
- Grazing (both wild and domestic)
- Hunting

VII. CONSERVATION STRATEGY

A. Northern Eagle/Southern Routt Area Goals and Objectives

The following goals and objectives were developed to more clearly guide management efforts of the Work Group in securing the long-term status of Greater Sage-Grouse while also meeting the needs of the other resources and involved groups and individuals.

Greater Sage-Grouse Population Goal:

• Maintain the current population and increase to a population of 500 birds during the breeding season.

Five-hundred breeding individuals is considered to be the minimum long-term level to maintain a persistent population (Franklin 1980, Soule 1980, Braun 1995). The present 2004 estimate of the breeding population of Greater Sage-Grouse in the Plan area is 304-489 birds based on 95 males counted on 6 active leks. Three-year averages of counts of males on leks will be used to assess population trend (2002-03-04, 2003-04-05, etc.). Three-year averages are used to dampen annual fluctuations so that we do not overreact to variables such as weather, expertise of lek observers, and lek accessibility. Three-year averages show that the total male high count has increased from 92 (1998-2000) to 97 (2002-2004). The goal is based on the absence of catastrophic weather and other events that may alter sage-grouse habitat. Further, as new information is obtained, changes in these goals may be necessary. The work group will review this goal every year.

Greater Sage-Grouse Habitat Goal:

• Maintain on suitable sites across the Northern Eagle/Southern Routt landscape relatively large, contiguous stands of sagebrush with a variety of vegetative conditions interspersed throughout, in the desired arrangement with good connectivity to provide the quantity and quality of sage-grouse habitat to support the desired population of 500 birds.

The long-term (beyond 20-50 years) survival of this population depends on connections to and exchange of individuals with other nearby populations to supplement the size of the population as well as increase or maintain genetic diversity. These connections almost certainly existed within the last 50 years. In the near future, the Work Group should consider population and habitat matters beyond the Plan boundaries in the direction of Radium and Kremmling to establish connections with the Middle Park population, and from Phippsburg to Twentymile Park and the Hayden area to connect with the northwest Colorado/Wyoming population. The most likely reason for separation of the population from Radium is pinyon-juniper encroachment; the

separation from the Hayden area is likely a combination of crop cultivation and coal mining. Many of these reasons can be overcome with time and vegetation management as long as there are no permanent land use changes (i.e., developments).

VIII. CONSERVATION ACTIONS AND IMPLEMENTATION

Goals and objectives make up the backbone of the Northern Eagle/Southern Routt Greater Sage-Grouse Conservation Plan and establish a framework for developing conservation actions. Conservation actions are designed to meet the Plan's goals and accomplish one or more of the objectives. These actions address issues that affect sage-grouse and/or their habitat. Due to the interrelationship of the habitat components, resource values, and issues, many actions may apply to more than one objective. Any additional actions identified at a later date will be analyzed by the Work Group for application and designed to ensure the appropriateness and compliance with the goals and objectives set forth in this Plan. Following Work Group agreement, they will be added to the Plan.

Plan implementation will start with actions the Work Group believes will be most effective at accomplishing the conservation goals. The group recognizes the need to act opportunistically to carry out specific conservation actions. For example, a particular conservation action might be implemented sooner if funding becomes available, or if a group or individual steps forward to help with completing a task.

Some actions have already begun, or are ongoing. Other actions will need to be done continually throughout the Plan. These are normally a matter of policy or require small changes in the way resources are managed and land use activities take place. The adoption of these Conservation Actions is the responsibility of the Work Group. Specific steps or tasks needed to carry out a conservation action will be developed as needed. Every effort to leverage money and resources will be made. Many actions, such as vegetation treatments, are costly and will likely be dependent upon seeking cooperative funding from partners.

A. Utilities

Issues Related to Utilities

There are few rigorous published research data on the response of sage-grouse to electric transmission or distribution lines. Therefore, the Work Group felt that it was very important to stress the need for increased information on the impacts of utility lines on sage-grouse. Some of the concerns regarding utility lines and sage-grouse include the following. Utility lines may serve as perches for raptors, which then may increase predation rates on grouse or deter use of the immediate area by grouse. Mortality rates may also increase due to grouse colliding with utility lines. The above considerations caused Work Group members to be concerned with the potential impacts of utility lines on the local sage-grouse population. Several large utility lines run through sage-grouse habitat in Eagle and South Routt counties. Therefore the Work Group felt it was important to develop conservation actions relating to utility lines. In addition, as gas line construction and maintenance may also impact the sage-grouse, the conservation actions listed below also apply to gas utility companies.

Several representatives from the Utility Industry were invited to participate and help develop

conservation actions for Utilities. The Utility Industry representatives felt that it was important that they were involved in the development of the conservation actions in order to insure that the recommended actions would actually be achievable. The representatives noted that they had not been present during the development of other sage-grouse conservation plans, and therefore some of the plans developed actions that are impossible or not agreeable for the Utility Companies. The Utility representatives also discussed several projects they are initiating that are intended to benefit wildlife and noted that they would like to increase communication with the CDOW and the Work Group. Finally, Utility representatives pointed out that the actions should address the need for both new construction and maintenance of existing power lines. The Utility representatives, with the concurrence of the Work Group members present, developed the following conservation actions

Goal:	Objectives:	Actions:	Who:	When:
Goal: Provide utility access to residents in northwest Colorado while minimizing the adverse impacts to Greater Sage- Grouse populations in the area.	1. Minimize potential impacts to sage-grouse populations from utility construction and maintenance.	Actions: 1a. Consult with the Colorado Division of Wildlife (CDOW) during transmission and distribution line siting and new gas line projects to minimize impacts to Greater Sage-Grouse populations. Utility construction will avoid critical periods and sensitive areas where technically and economically feasible.	Who: Utility Companies, CDOW	When: Ongoing
		1b. Schedule regular maintenance to minimize impacts to sage-grouse populations during critical periods. Maintenance in emergency situations will be unrestricted.	Utility Companies	Ongoing
		1c. Avian protection devices, which include raptor perch deterrents, will be utilized when deemed appropriate to protect sage-grouse populations. CDOW will be consulted to determine appropriate measures to be taken.	Utility Companies, CDOW	Ongoing

Conservation Actions Relating to Utility Companies (Electric Transmission, Electric Distribution, and Gas)

co be Co Cl Pu ac sa	. Improve ommunication etween Utility companies, DOW, and ublic to better ccommodate age-grouse eeds.	2a. Share new lek/habitat/biology information as it becomes available with members of the Colorado Rural Electric Association, other electric transmission/distribution and gas utilities, the CDOW, and the Work Group. The information will be handled under the terms of existing or future confidentiality	CDOW, Utility Companies, Work Group	Ongoing
		agreements. 2b. Seek input from affected landowners and the CDOW on power line modifications proposed for Greater Sage- Grouse protection.	Utility Companies, CDOW	When necessary

B. Habitat Change

Issues Related to Habitat Change

The Work Group identified goals, objectives, and conservation actions for the issue of habitat change to move toward the desired quantity of and quality of sage-grouse habitat in areas appropriate for sagebrush-grassland plant communities. The goal is to improve or sustain the quantity and quality of habitats to benefit both sage-grouse and livestock. Work Group members participated in a field tour to view various sage-grouse habitats and discussed habitat changes they had noticed over the years. The habitat changes differ for Northern Eagle and Southern Routt counties (as discussed below).

"Habitat" and the vegetation that composes it change constantly in response to short-term influences such as annual precipitation and long-term influences such as gradual ecological succession (aging and eventual replacement of a plant community). In addition, events such as drought, storms, fire (or lack thereof), flooding, landslides, and human management activities may have long-term influences as well. Though we do not have detailed information and mapping on specific changes, some of the following events are known to have happened over the last 100-120 years.

• Changes from one vegetation type to another; in particular, changes from sagebrushgrassland communities to mixed sage-grass/pinyon-juniper woodland types in the Eagle and Colorado watersheds. Sagebrush-grass communities across the conservation plan area result in different "climax" plant communities. Valley bottoms, ridges and mesas in the upper Yampa and upper Egeria Creek areas in all likelihood would tend to stabilize as a sagebrush-grass dominated community given cooler, wetter climate conditions. In the absence of periodic fire in Eagle County, and with a drier, warmer climate, mountain shrub and pinyon-juniper woodlands tend to replace sagebrush-grassland communities. Pinyon-juniper encroachment is not an issue in much of the Southern Routt area because this type is not present.

- The abandonment or change of hay meadows and lettuce fields to native range.
- The loss of wet meadow riparian areas due to stream channel down cutting and water diversions. Loss of native wet meadows important to sage-grouse may have been offset in some areas by the presence of irrigated hay meadows, which are used by sage-grouse.
- Changes in age, structure, and density of sagebrush.
- Changes in the understory (grasses and forbs) in sagebrush communities.
- The invasion of noxious weeds.
- Changes in climactic conditions.

Characterizing specific areas as good, poor, or mediocre in terms of sage-grouse habitat is a sitespecific exercise and will need to be completed in the field. Some areas with poor understory vegetation or poor sagebrush growth may be a result of naturally poor site conditions and, thus, are not likely to respond to habitat manipulation. On the other hand, some areas may be productive sites that have been preferred by wild and/or domestic livestock resulting in modified plant communities. Some of these potentially productive sites may benefit from active vegetation management. All conservation actions listed below are voluntary. However, the hope is that landowners and land managers will take action to improve or sustain the quantity and quality of sage-grouse habitat in northern Eagle and southern Routt counties. Appendix B lists some possible funding sources to cost-share with landowners on habitat improvement projects.

Goal:	Objectives:	Actions:	Who:	When:
Develop	1. Define healthy	1a. Develop a list of best	CDOW,	Following
sagebrush	sagebrush	management practices that	BLM, USFS	Monsen
community	communities for	will help achieve the		document
goals that	the local	sagebrush community goals.		2004
provide the	environment and	The list will be adaptive to		
desired	develop	allow for practices, as new		
quantity and	management	information becomes		
quality sage-	practices to	available.		
grouse habitat	achieve healthy			
on a	sagebrush			
landscape	communities.			
level that				
benefits both				
livestock and				
sage-grouse.				

Conservation Actions Relating to Habitat Change

	1b. Encourage landowners and land managers to use the best management practices for sagebrush communities	Landowners, CSU Extension, NRCS, CDOW, BLM, USFS	Ongoing
	1c. At request of landowner, provide expert assistance on management recommendations. If acceptable to landowner, provide opportunity for Work Group to participate in site visit.	CSU Extension, NRCS, CDOW, Partners for Wildlife, USFS	Ongoing
	1d. Monitor effectiveness of best management practices as they are applied. Provide updates and results of best management practices to Work Group.	CDOW, BLM, USFS	Ongoing
	1e. Develop Mapping database (GIS) with specific information on soils (where possible), sagebrush type and condition, historical habitat treatments, etc.	CDOW, BLM	Beginning 2004
2. Develop goals for healthy sagebrush communities for the different seasonal needs of sage-grouse. Use local knowledge	 2a. In areas of poor quality nesting habitat i. Seed area with grasses and forbs, go heavy on forbs if brood-rearing occurs in the area. Light disking & interseed, or drill seed 	CDOW, BLM, USFS, Landowners	Ongoing
and available research to define the seasonal needs and habitat requirements. Take appropriate voluntary actions to improve sage- grouse habitats.	ii. If sage is too dense, consider thinning by roller- chopping, light disking, Dixie Harrow, Lawson Aerator or other methods. Apply best management practices on a case by case basis. Use Connelly et al. (2000) guidelines as reference-page 19.	CDOW, BLM, USFS, Landowners	Ongoing

	iii. Remove smooth brome where there is a preponderance of smooth brome in the understory and interseed more suitable grasses and forbs.	CDOW, BLM, USFS, Landowners	Ongoing
	iv. Retain residual cover through fall and winter into nesting season.	CDOW, BLM, USFS, Landowners	Ongoing
	2b. Brood-rearing i. Restore riparian systems.	CDOW, BLM, USFS, Landowners	Ongoing
	ii. Raise water table – raise channel bottom from deeply incised gullies.	CDOW, BLM, USFS, Landowners	Ongoing
	iii. Restore old ponds/Construct new ponds in areas lacking water.	CDOW, BLM, USFS, Landowners	Ongoing
	iv. Preserve irrigated hay meadows.	CDOW, BLM, USFS, Landowners	Ongoing
	2c. Lek Areas i. Mechanically treat historic lek areas where sagebrush density has increased.	CDOW, BLM, Landowners	Ongoing
	ii. Clear new lek sites.	CDOW, BLM, Landowners	Ongoing
	2d. Winter Habitat i. Manage for vigorous stands of sagebrush in known critical winter range (based on current knowledge, telemetry study may provide more detailed information).	CDOW, BLM, USFS, Landowners	Ongoing
	2e. Identify and map key seasonal habitat areas.	CDOW, BLM, Work Group	As part of telemetry study (2004)
3. Manage for interconnected	3a. Plan proposed treatments in context of past treatments	Landowners, BLM,	Ongoing

aagabmaab	and other proposals or	CDOW	
sagebrush communities that	and other proposals on	CDOW, NRCS	
minimize habitat	adjacent ownerships to maintain continuity of	INICS	
loss.	sagebrush communities.		
 4. Identify	4a. Lack of quantity or quality		
limiting habitats	of sagebrush cover from past		
within the South	events or actions (e.g.,		
Routt/Eagle	drought, diseases, spraying,		
landscape. If any	brush beating, intentional		
of the following	burning, or wildfire, excessive		
are found to be	herbivory (any animal that		
limiting, the	eats plants) etc.)		
recommended	i. Carefully consider further	Landowners,	Ongoing
actions are	reduction in sagebrush	BLM,	
suggested.	acreage in key seasonal	CDOW,	
	habitat areas (would not	NRCS	
	necessarily preclude thinning		
	or other treatments if		
	appropriate)		
	ii. Restore Sagebrush –allow	Landowners,	Ongoing
	re-establishment over time if	BLM	Ongoing
	underway.	DEM	
	iii. Manage for	Landowners,	Ongoing
	interconnection of sagebrush	BLM,	
	stands – some degree of	CDOW,	
	interspersion of sage with	NRCS, USFS	
	grass areas is desirable, as is		
	interspersion of sagebrush		
	stands of different ages, but		
	the landscape needs to remain		
	predominantly a sagebrush		
	community.		
	iv. Allow for adequate	Landowners,	Ongoing
	sagebrush recovery to meet	BLM	Ongoing
	sage-grouse habitat		
	requirements.		
	4b. Large expanses of old		
	dense sagebrush with little		
	understory.		
	i. Consider thinning by roller-	Landowners,	Ongoing
	chopping, light disking, Dixie	BLM,	
	Harrow, Lawson Aerator,	CDOW,	
	spraying or other methods.	NRCS, USFS	

ii. Consider treatments of varying patch sizes to create a mosaic of open areas interspersed with sagebrush.	Landowners, BLM, CDOW, NRCS, USFS	Ongoing
iii. When planning sagebrush treatments, treat older more dense sagebrush while allowing sagebrush regeneration in other areas. Sagebrush treatments in winter range areas may not be appropriate.	Landowners, BLM, CDOW, NRCS, USFS	Ongoing
4c. Sagebrush is giving way to another vegetation type (e.g. pinyon-juniper (P-J) and noxious or invasive weeds).		
 i. Remove P-J mechanically while retaining the sagebrush community. a. Chainsaw if widely scattered or rough terrain (draws) b. Roller-chop – destroys/mulches P-J, some larger sage, thins sage, can seed simultaneously c. Hydro-Axe – mulches P-J more finely than roller- chopping d. May require continuous management every 10-15 yrs, unless seedling/saplings shorter than sage are hand cut 	Landowners, BLM, CDOW, NRCS, USFS	Ongoing
 ii. Prescribed Burning a. Probably solves P-J problem longer term, but sage does not resprout and will not recover for 15-20 years or more. b. Burns should be planned for small areas to allow for continued dominance of sagebrush in landscape. For 	Landowners, BLM, CDOW, NRCS, USFS	Ongoing
example, small burns up draws may help restore some		

riparian vegetation and water table while retaining sagebrush on uplands.		
iii. Consider and mitigate the potential for weed invasion when planning and implementing habitat treatments.	Landowners, BLM, CDOW, NRCS, USFS	Ongoing
iv. Encourage landowners to seek assistance from local weed board and extension when treating noxious weeds.	Landowners, BLM, CDOW, NRCS, USFS, CSU Extension	Ongoing

C. Disease and Pesticides

Issues Related to Disease and Pesticides

At the present time, disease and pesticides are not known to be a problem for sage-grouse in the Northern Eagle/Southern Routt Plan area.

Very little information is known on diseases affecting sage-grouse populations. Known diseases include Mycoplasma, Avian Influenza, Salmonella, West Nile Virus, Exotic Newcastle Disease and some parasites. However, most of these diseases have not been found to be a problem in Colorado. The potential threat from West Nile Virus became real in 2003 as the virus arrived in western Colorado and was confirmed to have caused the death of numerous Greater Sage-Grouse in Wyoming, Montana, and Alberta. Although the Work Group acknowledges that there is very little this group can do to prevent West Nile Virus, the group developed some conservation actions to address gathering more information on West Nile Virus.

Threats from pesticides come from both insecticides and herbicides. Direct affects from insecticides could come from the actual application, but little is known about the direct effect of insecticides on sage-grouse. Insecticides could also indirectly affect sage-grouse by decreasing the availability of insects to young sage-grouse during their rapid growth period following hatching. The most important consequence of herbicides could be loss of sagebrush and forbs. Herbicides have been used to remove sagebrush from areas, which can have a dramatic effect on sage-grouse habitat. Well planned treatments that consider sage-grouse habitat requirements can be used to benefit sage-grouse. Herbicide application may cause a reduction of forbs that are important grouse foods. Many perennial weeds are best controlled with late-summer/early fall herbicide applications, and this timing minimizes impact to most forbs that are important for young grouse. The Work Group's overall goal is to increase awareness of potential problems of herbicides, encourage proper use of pesticides, and respond to problems that could occur. Most pesticide effects can be avoided by following label directions and considering the application timing and location in relation to sage-grouse activity.

Conservation Actions Relating to Disease and Pesticides

Goal:	Objectives:	Actions:	Who:	When:
Monitor the	1. Disease	1a. Publicize information on	CDOW, CSU	Beginning
impacts of		West Nile Virus. Request	Extension	2004
disease and		that people bring dead sage-		
pesticides on		grouse (fresh carcasses) to		
sage-grouse		CDOW for testing.		
populations.				
		1b. Monitor radio-collared	CDOW	Beginning
		sage-grouse more frequently		2004
		during mosquito season.		
	2. Pesticides	2a. Coordinate with CSU	Work Group	Ongoing
		Extension, Animal and Plant		
		Health Inspection Services		
		(APHIS), and CDOW on		
		recommendations for		
		insecticide and herbicide		
		treatments to minimize		
		impacts to sage-grouse.		

D. Land Use Changes and Residential Development

Issues Related to Land Use Changes and Residential Development

Changes from agricultural and open rangeland to residential, commercial and industrial areas result in permanent loss of sage-grouse habitat. Southern Routt and Northern Eagle counties are experiencing increasing development pressure from Steamboat Springs from the north and Vail from the south. Short term pressure stems mostly from subdivision of large acreages into 35 acre parcels. However, it is likely that increasing development pressure will result in increasing growth of local towns, including pressure to split 35 acre parcels and to increase commercial and industrial development.

The Northern Eagle/Southern Routt Greater Sage-Grouse Work Group encourages the CDOW to continue to identify sage-grouse issues in land use planning processes to help achieve the objectives listed below. In addition, the Work Group may decide to become involved if members feel it is necessary.

Goal:	Objectives:	Actions:	Who:	When:
A. Develop	1. Minimize the	1a. Map and monitor leks and	CDOW	Ongoing
conservation	loss of critical	other critical sage-grouse		
actions	sage-grouse	habitats in jeopardy due to		
relating to	habitats due to	development.		
residential	development.	_		
development	_	1b. Identify and map areas	Counties and	Ongoing
that will		where development could	CDOW	

Conservation Actions Relating to Land Use and Residential Development

allow for healthy Greater Sage- Grouse populations and habitat while also allowing for residential and community		potentially fragment existing populations. 1c. Encourage incentives for landowners to avoid, minimize, or mitigate loss of sage-grouse habitat (i.e. conservation easements, transfer of development rights, land exchanges, etc.).	Counties	Ongoing
growth.		1d. If habitat loss occurs through development, encourage developers to protect, enhance or restore sage-grouse habitat onsite or offsite to offset the loss.	Counties and CDOW	Ongoing
	2. Minimize fragmentation of sage-grouse habitats due to development.	2a. Encourage clusters, density credits (e.g. Planned Unit Developments and Land Preservation Subdivisions), development rights transfers and other mechanisms to minimize the loss or fragmentation of sage-grouse habitat.	Counties	Ongoing
	3. Minimize impacts to sage- grouse through the County Land Use Planning Process.	3a. Encourage counties to develop a consistent process for sending development proposals relevant to sage- grouse, including roads, to CDOW and Work Group members.	Counties and CDOW	Ongoing
		3b. Work with County planners and County Commissioners on development and modification of land use and zoning plans to protect critical sage-grouse habitats.	CDOW	Ongoing
		3c. Provide testimony at County Commission and planning meetings to avoid,	CDOW and Work Group	Ongoing

 minimize, rectify, or mitigate impacts of development on sage-grouse. 3d. Provide information to planners, County Commissioners, developers, and home owners regarding sage-grouse habitat requirements. 	CDOW	Ongoing
3e. Create and periodically update sage-grouse distribution maps to be used by planners to determine if development activities are occurring in critical sage- grouse habitats.	CDOW	Ongoing

E. Reservoir Development and other Water-related Issues

Issues Related to Reservoir Development and other Water-related Issues

Construction of large reservoirs in sage-grouse habitat represents a potential for permanent loss of habitat. Potential reservoir sites could inundate low elevation areas dominated by sagebrush vegetation communities in Northern Eagle and Southern Routt counties. In particular, Denver Water holds a conditional storage right for a 350,000 acre foot impoundment on Alkali Creek north of Wolcott. This reservoir would inundate the majority of the larger, contiguous sagebrush communities in the lower Alkali Creek basin, which at one time had significant sage-grouse activity. The potential for grouse returning to the area on their own or through transplant efforts exists, but would be lost if a large reservoir was built.

Other water issues of concern or opportunity relate to hay meadows, riparian areas and opportunities for water rights holders to voluntarily provide water for sage-grouse habitat needs. Riparian areas and meadows could be enhanced to provide improved brood-rearing habitat for grouse. Such actions would be voluntary and within constraints of existing water rights.

Goal:	Objectives:	Actions:	Who:	When:
Develop	1. Work with	1a. Work with water	CDOW,	As
conservation	water	development interests to seek	Work Group,	necessary
actions	development	avoidance, changes to, or	Water	
relating to	interests to	mitigation for water projects	Development	
water	consider sage-	that could displace sage-	Community	
development	grouse habitat	grouse and their habitat.		
that will	when planning			
allow for	future projects.	1b. If a large reservoir project	CDOW,	As
continued		appears likely, work towards a	Work Group,	necessary
persistence of		cooperative partnership that	Water	
sage-grouse		considers mutual benefits.	Development	
populations		For example, potential	Community	
and habitat		benefits for sage-grouse might		
while also		be improved brood rearing		
allowing for		habitat in wet areas,		
water use in		conservation easements to		
the local area.		protect habitat, or habitat		
		mitigation banking.		
			CDOW	A -
		1c. If a large reservoir project	CDOW,	As
		appears likely, convene	Work Group	necessary
		Northern Eagle/Southern		
		Routt Work Group to		
		represent sage-grouse		
		concerns and address		
		conservation actions relating		
		to reservoir development.		
		1d. If a large reservoir project	CDOW,	As
		appears likely, consider the	Work Group,	necessary
		potential impacts to sage-	Water	neeessary
		grouse from indirect effects	Development	
		such as recreation, real estate	Community,	
		development, and road	County	
		realignment.	Planning	
			Departments	
	2. Work with	2a. Work with willing	Landowners,	Ongoing
	willing local	landowners to continue to	CDOW,	_
	interests to ensure	irrigate hay meadows that	BLM, USFS	
	sufficient water is	provide brood rearing habitat.		
	available annually			
	in key sage-grouse	2b. Work with willing	Landowners,	Ongoing
	brood rearing	landowners to keep water	CDOW,	
	habitat.	rights tied to the local areas.	BLM, USFS	

Conservation Actions Relating to Reservoir Development and other Water-related Issues

	2c. If possible, work with willing landowners to provide late summer irrigation in critical brood rearing areas.	Landowners, CDOW, BLM	Ongoing
	2d. Work with willing land managers to provide livestock impoundments, guzzlers, and spring developments, for improved sage-grouse habitat.	Landowners, CDOW, BLM, USFS	Ongoing

F. Recreation/Travel Management

Issues Related to Recreation/Travel Management

Although the Work Group recognized that recreation is not the sole reason for decline in sagegrouse in Northern Eagle/Southern Routt counties, the Work Group identified the following issues pertaining to recreation. Human population growth and increased resort development in Eagle and Routt counties have resulted in an associated increase in recreational activity. Recreational activities in the area include, but are not limited to, hiking, mountain biking, horseback riding, OHV use, hunting, dispersed camping, cross-country skiing, snowshoeing, and snowmobiling. When recreational activities occur on a recurring basis in sage-grouse habitat during critical periods, such activities have the potential to disturb or alter sage-grouse habitat use. Critical periods include the breeding period, which includes strutting and nesting, and during the winter months. In addition to direct disturbance, various recreational activities also cause habitat degradation such as soil erosion and damage to plant communities.

The Bureau of Land Management manages large portions of Northern Eagle County lands. These areas are open to motorized vehicles unless otherwise noted though formal travel management planning. Boco Mountain, Greenhorn Mountain, and West Hill areas, which have historic sage-grouse habitat, are all areas of high motorized recreational use. Other recreational uses also occur in these areas including mountain biking, hiking, horseback riding, snowshoeing, and cross-country skiing. Continued access in these areas is important to the recreational user groups. Organized recreational user groups wish to work collaboratively with public land administrative agencies to pro-actively support conservation efforts and mitigate users' conflicts. Sage-grouse habitat in Southern Routt County is largely on private lands where public recreation is more limited.

Lek viewing was also identified as a possible activity that might affect sage-grouse. However, many of the currently active leks are on private land where access would depend on permission from the private landowner. In Eagle County, most of the historic leks occur on BLM lands.

Goal:	Objectives:	Actions:	Who:	When:
Conduct recreational activities in a manner that is not disruptive to sage- grouse and their habitat.	1. Work with recreational interests to identify and compare critical sage-grouse areas and preferred seasonal recreational areas.	1a. Identify and map areas of high recreational use within sage-grouse habitat for use in guiding management decisions.	CDOW, Recreation Groups	Beginning 2004
	2. Provide information to recreationists and interested public about the potential impacts of recreational	2a. Prepare and distribute educational materials about sage-grouse to recreational groups, tourists, pet owners, private landowners, and lek viewers.	CDOW, Recreation Groups	Beginning 2005
	activity on sage- grouse, including recommendations to minimize disturbance.	2b. Provide information and signage at areas where management actions relating to sage-grouse are in effect (e.g., designated trails, seasonal closures).	CDOW, USFS, BLM, Recreation Groups	Beginning 2005
	3. Minimize the negative impacts of recreational activities on sage- grouse.	3a. Map critical habitat (see below) while also managing recreation on public lands on a case-by-case basis allowing protection while also considering recreational users' interests. Critical habitat: Breeding habitat defined as mapped potential breeding habitat near all lek sites (active and historic). Winter habitat defined as mapped for the local population.	CDOW, USFS, BLM	Ongoing
		3b. Encourage land managers to manage human recreation activities on land critical to sage-grouse during the breeding seasons and on	Private Landowners, Land Management Agencies	Ongoing

Conservation Actions Relating to Recreation/Travel Management

	• ~		
	winter range to benefit sage- grouse.		
	3c. Advocate for increased monitoring and enforcement of existing regulations where conflicts have been identified or may arise.	CDOW, BLM, USFS, Recreation Groups	Ongoing
4. Incorporate sage-grouse needs into BLM and USFS planning.	4a. Seek the development of a realistic and enforceable travel management plan to protect lek, nesting, brood rearing, and winter habitats.	BLM, USFS Recreation Groups, Work Group, CDOW	Next plan revision
	4b. Consider the impacts to sage-grouse when designing new roads and trails or modifying roads and trails.	CDOW, BLM, USFS, Recreation Groups	Ongoing
	4c. When existing roads/trails conflict with sage-grouse habitat requirements, consider management options such as seasonal use restrictions, closure, removal, realignment, etc.	BLM, USFS, Private Landowners	Ongoing
	4d. Revegetate closed roads in sage-grouse habitat with plant species beneficial to sage-grouse.	BLM, USFS, CDOW	Ongoing
5. Minimize disturbance from recreational lek viewing.	5a. Treat lek locations as vital information. The Work Group discourages widely publishing lek location information.	CDOW, USFS, BLM	Ongoing
	5b. Develop and distribute protocols for ethical lek viewing to potential lek viewers.	CDOW, Landowners, Birding Groups, Guides	Beginning 2005

5c. At leks with recreational	CDOW,	As
viewing, monitor and quantify	Landowners,	necessary
effects of viewing on lek	Birding	
attendance patterns, especially	Groups,	
for females.	Guides	

G. Predation

Issues Related to Predation

Although the Work Group recognizes that no one factor is likely the cause for the decline of sage-grouse in Routt and Eagle counties, many Work Group members believe that predation is one of the most important issues to consider. Some Work Group members believe that predator numbers have increased dramatically in the area coinciding with the decline in domestic sheep numbers. Sheep ranchers historically killed many predators in the area. Work Group members also note that regulations have changed, which make it more difficult to kill (control) predators (e.g. banning the use of 1080 and a statewide ballot initiative that banned most forms of trapping).

Some members of the Work Group note that sage-grouse are killed by predators and have always been killed by predators. These Work Group members believe that predation is not a limiting factor in sage-grouse populations provided that adequate cover is available. In addition, some Work Group members believe that predator control over broad geographic areas is impractical and will not be effective without habitat improvement. Predator control to increase production and recruitment in bird populations has been used in extreme cases such as endangered species, but has been effective and incorporated only on small, intensively managed areas.

Sage-grouse and other ground nesting birds have developed effective strategies for hiding from predators when they occupy habitat of sufficient quality. Schroeder and Baydack (2001) suggest that predation has the potential to affect the annual life cycle of sage-grouse in three primary ways 1) success of nests, 2) survival of juveniles, and 3) annual survival of breeding-age birds. However, little is known about the relative importance of predation on the viability of grouse populations.

Documented nest predators include ground squirrel, weasel, badger, elk, coyote, common raven, American crow, red fox, striped skunk, black-billed magpie and various species of snakes. Numerous species have also been documented killing and/or consuming adult sage-grouse and include Cooper's, ferruginous, red-tailed and Swainson's hawks, northern goshawks, coyote, red fox, bobcat, and golden eagle. Numerous predator species are also known to kill juvenile sagegrouse. Because of the small size of juvenile grouse, additional predators have been documented and include American kestrels, merlin, northern harrier, common raven, and weasel. Some Work Group members also feel that birds such as great horned owl, screech owl, short-eared owl, loggerhead shrike, and northern shrike might kill sage-grouse in the area.

Some of the Work Group members are particularly concerned with the increased diversity of predators in local sagebrush communities. For example raccoons, striped skunk, and red fox are not believed to have inhabited sagebrush communities prior to human settlement. However,

humans have introduced additional food supplies (grain, garbage, carrion) and places for such predators to over-winter and rear their young (abandoned buildings, barns, haystacks). Longterm Routt County ranchers note that raccoons only began showing up in the area in the 1960s. Red fox are common in Routt County, but are not believed to be common yet in Northern Eagle County. In addition, raptors, eagles, and ravens now have more places to nest and perch in the form of planted trees and artificial structures built by humans. Connelly et al. (2000) suggest that as habitat has become more fragmented, the addition of nonnative predators (red fox, domestic dogs and cats) and the increased abundance of native predators (i.e. common ravens and crows) can result in decreased nest success. Red fox have been implicated in affecting nest success and the annual survival of breeding age birds. Researchers in Utah's Strawberry Valley area suggest that red fox are responsible for preying upon the sage-grouse population in that area (Flinders 1999). Red fox have been implicated in other areas, but rigorous field studies are needed to support or refute these hypotheses (Connelly et al. 2000).

Landowners are also concerned with increasing numbers of Wyoming ground squirrels. Routt County poisoned ground squirrels until 1991 and landowners believe many more ground squirrels exist today. Ground squirrels have been documented as a sage-grouse nest predator, however, it is not known if ground squirrel nest predation significantly impacts sage-grouse populations. Connelly et al. (2000) suggested that several studies on nest success have found nest success to be greater than 40% and that nest predation does not appear to be a problem across the range of sage-grouse. In contrast, Gregg (1991) and Gregg et al. (1994) suggested that nest predation may be limiting grouse numbers in Oregon. Research in Moffat County has found nest success between 45-60% (Hausleitner 2003, A. D. Apa unpublished data).

Most of the Work Group believes that we need more information on specific sage-grouse predators in the local area. More information is needed on whether predators are having a negative impact on the viability of the sage-grouse population in Northern Eagle and Southern Routt Counties. Research could help determine if specific predators are having a negative impact during specific periods of sage-grouse survival (e.g., nest success, juvenile survival, and adult survival). Research is necessary before the Work Group recommends specific predator control. Any recommended control will be species and site specific. In addition, it is important to consider unanticipated effects of predator control. For example, controlling red fox and coyotes might have the unanticipated effect of increasing ground squirrel numbers, which in turn may increase sage-grouse nest predation. On the other hand, reducing ground squirrels, which are common prey for some of the predators that also prey on sage-grouse, could possibly increase predation pressure on sage-grouse.

Conservation Actions Relating to Predation

Goal:	Objectives:	Actions:	Who:	When:
Minimize predation of sage-grouse to enhance production, recruitment, and survival	1. Move toward a better understanding of local predator/prey relationships relating to sage-	1a. Obtain funding for and initiate research to monitor local predator populations and how they affect the sage-grouse population.	CDOW, Work Group, BLM, USFS, CDOW, CSU Extension	Beginning 2005
while also maintaining a balance of native predators.	grouse.	1b. Obtain funding for and initiate research to identify if specific predators are negatively impacting specific periods of the sage- grouse life cycle.	Work Group, BLM, USFS, CSU Extension	Beginning 2005
		1c. If research documents that predation is having a significant negative effect on the local sage-grouse population, obtain funding and implement appropriate site and species-specific predator practices in accordance with CDOW and USDA predator management plans and policies.	CDOW, USDA	As necessary
	2. Maintain high quality sage- grouse habitat to reduce predation opportunities.	2a. Use best management practices in habitat management to improve or maintain vegetation in sage- grouse habitats (see Conservation Actions for Habitat Change, and Conservation Actions for Grazing).	CDOW, Work Group, BLM, USFS	Ongoing
		3a. Follow Conservation Actions for Power lines in order to reposition new power lines and install		

3. Reduce or modify factors that facilitate predation.	raptor deterrents when applicable and feasible. 3b. Selectively remove trees, remove/modify raptor perches, and maintain quality sagebrush habitat, where predation concerns on sage-grouse have been identified.	Utility companies, CDOW, Work Group CDOW, BLM, Work Group	Ongoing
			2 0

H. Grazing

Issues Related to Grazing

Grazing animals are part of the landscape. Some grazers are wild and some are domestic. The animals can have positive or negative effects on the landscape, depending on desired conditions. In considering grazing and sage-grouse, the effects of wild and domestic grazers cannot easily be separated, so the Work Group is addressing both in this section.

The Work Group does not believe that any one factor, including grazing, is the sole reason for sage-grouse decline in the area. There is a lack of credible scientific evidence that directly links grazing (wild or domestic) with declines in sage-grouse numbers (Crawford et al. 2004). Having said that, the Work Group does not desire to see this species disappear from the area and will work with the CDOW and other interested parties to make sure that grazing practices are compatible with sage-grouse to the extent possible.

Domestic and wild ungulate grazing are dominant land uses on public and private lands in Routt and Eagle counties. Sound grazing management promotes the use of forage resources, while having a neutral or positive effect on plant vigor. The Work Group recognizes that drought is a critical factor in grazing management as it relates to pounds of available forage for both domestic and wild ungulates. Proper livestock grazing and wildlife management can maintain and perhaps enhance desirable plant communities by preventing the invasion of noxious weeds, improving vegetation palatability, and promoting residual cover. Proper grazing can also increase plant diversity and improve riparian areas. Improper grazing has the potential to reduce the availability of food and cover for sage-grouse by affecting the composition and structure of grasses, forbs, and shrubs. It is important to consider sage-grouse habitat needs when evaluating big game population objectives and livestock stocking rates.

Currently, the primary grazers in the conservation plan area are deer, elk, cattle, and domestic sheep. (For purposes of this discussion, "grazing" includes browsing unless otherwise

specified.) Over the last 50 years, numbers of deer, cattle, and sheep have declined or remained stable in varying proportions, while elk numbers have increased.

The CDOW manages deer and elk populations toward objectives set in herd management plans, also known as Data Analysis Unit Plans (DAU Plans). The purpose of a herd management plan is to provide objectives for managing a big game species in a specific geographic area that includes the species' seasonal movements. These objectives are based on biology, as well as the desires of landowners, residents, land management agencies and other interested publics. Herd management plans must ultimately be approved by the Colorado Wildlife Commission and are reviewed every 5 to 10 years and changes are made if warranted. A traditional herd management plan contains two primary goals: the number of animals the area should contain and the sex ratio of males to females in that herd. Population estimates are derived using computer model simulations that involve estimations for mortality rates, hunter harvest, wounding loss and annual production. These simulations are then adjusted to align on measured post-hunting season age and sex ratio classification counts. A draft revised elk DAU plan covering much of the Northern Eagle/Southern Routt area is on hold because of concerns about chronic wasting disease (CWD), a fatal neurological disease in deer and elk. The most recent population estimate is higher than the revised plan's proposed population objective. The CDOW is managing the herd to decrease elk numbers toward the proposed draft objective.

Cattle and sheep numbers are determined by private landowners on their own lands, and in conjunction with BLM or U.S. Forest Service on public lands. Current domestic sheep activity is primarily in the State Bridge/Wolcott/Castle Peak area.

Wild and domestic grazing animals follow the same general pattern, that is, they use lower elevations in winter, moving to wetter, more productive ranges as spring turns to summer, and back to lower elevations in the fall as winter approaches. Sage-grouse generally occupy the lower to mid elevations areas grazed more heavily in fall, winter and spring. Grazing animals are at least passing through sage-grouse areas in spring and fall, and may be cohabitating with sage-grouse habitat during the winter months. Domestic livestock are usually fed hay in winter and early spring in pasture areas; deer and elk move freely unless restricted by snow depth.

Two key issues relate to grazing and sage-grouse: 1) the potential impact of herbivores on grouse nesting and hiding cover depending on the timing of grazing; (grazing in grouse nesting areas from late summer through early spring can remove grasses that could provide nesting cover in the spring) and 2) the potential for wild herbivores to negate the benefits of a domestic livestock grazing plan intended to leave cover for grouse.

Domestic Livestock Grazing

Healthy and productive public and private rangelands are the foundation of a profitable and sustainable ranching industry and abundant wildlife. Many ranches depend on public land grazing for economic viability, just as many species of wildlife, including sage-grouse, depend on lower elevation private lands during their annual lifecycle. Private ranches contribute some of the highest quality sage-grouse habitat in Southern Routt and Northern Eagle counties. The lek with the highest number of sage-grouse in the area is on private ranch land in Southern Routt County. The largest lek counts in Eagle County are also on private land.

Emphasis should be placed on maintaining these lands as viable economic units to preserve large and significant areas of privately owned habitat. The alternative is habitat fragmentation and increased human impacts when agricultural lands are sold for development. It is important to recognize that many ranches with significant private land holdings depend on public land grazing allotments for the viability of their operations. Therefore management decisions on public land can influence private land use patterns.

Wild Ungulate Grazing

This issue is closely related to the issue of domestic livestock grazing. The question revolves around whether or not the extent and timing of grazing by wild ungulates, (particularly elk) can negatively affect sage-grouse and their habitat. First, are elk eating vegetation that might otherwise provide food, hiding, or nesting cover for sage-grouse? Second, could foraging elk negate positive grazing management actions taken on public or private lands meant to leave cover for sage-grouse?

Many agree that these scenarios are possible, and there are areas where the first occurs. There may be other areas where elk are not a problem (case by case basis). The second point arises from the concerns of ranchers that altering domestic grazing practices at inconvenience and expense to their operation may yield no positive effect for sage-grouse habitat if elk negate the benefit.

In addition to being closely related to the livestock grazing issue, the issue of elk management and herd numbers is particularly contentious. Various attempts and efforts have not lead to large reductions of the elk herd. This year (winter 2003-2004) has seen a decrease in elk numbers so some of the efforts may be working. Reducing elk numbers is beyond the scope of this conservation plan. The Northern Eagle/Southern Routt Conservation Plan area overlaps several different deer and elk DAUs, but the primary DAU of interest is elk unit E-6, which comprises the entire White River Plateau and the Danforth Hills area southwest of Craig.

It is difficult to quantify specific issues related to grazing of wild and domestic animals. On one hand sage-grouse have adapted to existing ranching and livestock grazing systems because the grouse still exist at these sites. However it will never be known whether the pre-domestic grazing (prior to 1870) bird populations were less or more thus making the issues and impacts of grazing an important part of the strategy for sage-grouse conservation. Few studies have directly addressed the effect of livestock or wildlife grazing on habitat use by sage-grouse. Thus, rangeland and wildlife must rely on indirect evidence as it relates to grazing and sage-grouse (Crawford et al. 2004). This leaves the central issue of what it is about ranching production, i.e., grazing that is good, neutral or detrimental towards sage-grouse recovery. The Conservation Actions Related to Livestock Grazing are meant to address this issue, and the Conservation Actions relating to Wild Ungulates are intended to address the wildlife component of the grazing issue.

Conservation Actions Relating to Domestic Livestock Grazing

Goal:	Objectives:	Actions:	Who:	When:
Continue to	1. Maintain and	1a. Encourage local, state,	Work Group	Ongoing
foster a	enhance large	and federal policy makers to		

sustainable and economically viable ranching community while also providing high quality sage-grouse habitat.	scale open range habitats to provide both sage-grouse habitat and livestock forage.	 consider the importance of the economic viability of ranching (both public and private land) in providing sage-grouse habitat. Examples include: managing elk populations, county planning. 1b. Educate stakeholders about grazing systems and grazing strategies for 	Work Group	Ongoing
		improved grouse habitat and survivability.		
		1c. Document (monitor) residual grass cover before and after domestic livestock grazing to determine if the removal of the residual grass is a result of elk grazing.	BLM, USFS, CDOW, Private Landowners	Ongoing
		1d. Continue to enhance and improve rangeland (public and private) by using all available tools to land managers. These tools include, but are not limited to, timing and intensity of domestic grazing, weed control, fire, water development, vegetation management, and wildlife population management.	CSU Extension, CDOW, Private landowners, BLM, USFS	Ongoing
	2. Improve, if possible, livestock management for sage-grouse habitat and livestock forage	2a. Fund further research that scientifically shows how or if domestic grazing and wild ungulate grazing affects grouse populations during breeding and nesting.	Universities, CDOW, CSU Extension	Beginning 2005
	sustainability.	2b. Develop small watering systems away from riparian areas on both private and public land to better disperse livestock and wildlife while	Private Landowners, BLM, USFS, CDOW, HPP, NRCS	Ongoing

	also providing moist areas for broods. 2c. Manage livestock movement through use of	Private Landowners,	Ongoing
	salt or minerals to benefitsage-grouse.2d. If research and/or range	BLM, USFS CSU	As
	2d. If research and/of range conditions show that grazing system changes would benefit sage-grouse, propose those changes to grazing systems on a case-by-case basis. If grazing changes are needed, consider elk numbers first before adjusting livestock numbers.	Extension, BLM, USFS, CDOW	As necessary
	2e. Identify and develop cost-share programs to help landowners implement actions to benefit sage- grouse.	NRCS, CDOW, BLM, USFS, Non-Profits, Partners for Wildlife	Ongoing

Conservation Actions Relating to Wild Ungulate Grazing

Goal:	Objectives:	Actions:	Who:	When:
In	1. Determine the	1. Identify, monitor, and map	CDOW,	Beginning
conjunction	extent of the	potential big game/sage-	BLM, Private	2005
with	effects elk may be	grouse conflict areas.	Landowners,	
sustainable	having on sage-		Work Group,	
livestock and	grouse habitat.			
sport hunting				
industries,	2. Manage wild	2a. Strive to maximize elk	CDOW,	Ongoing
ensure that	ungulate	harvest opportunities on	BLM, Private	
grazing by	populations to	public and private land.	Landowners,	
wild	meet desired		Work Group,	
ungulates is	sustainable plant			
not adversely	communities that	2b. Review and encourage	CDOW,	Within
affecting	provide sage-	coordination of big game herd	Work Group	DAU
sage-grouse	grouse habitat.	objectives in future DAU		planning
habitats.		plans and modify as necessary		schedule
		to improve conditions for		
		sage-grouse.		

	2c. Manage big game population levels and habitat to minimize or avoid resource conflicts on grouse habitats. This could include enhancing big game habitat elsewhere to attract big game off certain grouse habitats. Examples: burning, seeding, water development, etc.	CDOW, BLM, USFS, Private Landowners, Work Group	Ongoing
--	---	---	---------

I. Hunting

Issues Related to Hunting

The Colorado Division of Wildlife closed the sage-grouse hunting season in Eagle County (Game Management Units 25, 26, 35, 36, and 44) in 1995 because of declining sage-grouse numbers. Units 15, 131, and 231 in Routt County remained open in 1995 with a reduced bag limit, and were closed in 1996. The Work Group discussed the issue of hunting briefly. Some members of the Work Group would like to see sage-grouse hunting opened once the population reaches an adequate number. Other members discussed sage-grouse hunting in relation to blue grouse and had concerns that sage-grouse might be mistaken for blue grouse and harvested. The CDOW acknowledges that this happens occasionally, but does not believe the number to be significant.

The Work Group did not address the issue of hunting in detail nor develop conservation actions because there is a sage-grouse hunting closure currently in place. If and when the Northern Eagle/Southern Routt sage-grouse population reaches the population objective, then the Work Group will reconvene to decide on conservation actions relating to hunting.

IX. MONITORING AND EVALUATION OF CONSERVATION PLANNING EFFORTS

This Plan contains 88 conservation actions relating to 10 different issues that the Work Group identified as factors that have the potential to affect sage-grouse populations or sage-grouse habitat in Northern Eagle and Southern Routt counties, Colorado.

A radio telemetry study was initiated in October 2003 to gain a better understanding of seasonal habitat use and migratory patterns in the area as well as migratory overlap between the Eagle County birds and the Routt County birds. The CDOW, with the help of BLM partnership funding, will continue to monitor the collared birds and will report back to the Work Group to assist in management planning. This radio telemetry study will provide essential information on the specific habitats that the birds are using. The CDOW will conduct habitat measurements in the areas used by the radio-collared sage-grouse to gain a better understanding of sagebrush communities in the area.

Management efforts will focus on evaluating, enhancing, and protecting breeding, broodrearing, and wintering sage-grouse habitats. Conservation actions and management efforts relating to sage-grouse and their habitats will be monitored and adaptive management applied. Adaptive management is characterized by management that monitors results of policies and/or management actions, and then integrates these results into future actions to adapt policy and management actions as necessary.

The Work Group members recognize the need to continue to gather information and report on efforts to improve conditions for sage-grouse. Therefore, the working group will use a GIS database maintained and operated by CDOW to document habitat treatments designed to improve sage-grouse habitat in the area. The Work Group will also work with Eagle and Routt counties to document land use changes in sage-grouse habitat. In addition, the Work Group will work with the Counties and local Land Conservation Organizations to document the number of acres of sage-grouse habitat protected through conservation easements, etc.

The primary population data that will be collected includes total number of active and inactive leks, average number of males per lek, and number of new leks located annually. The CDOW will provide an annual report of these population data to the Work Group and U.S. Fish and Wildlife Service (USFWS).

Annual meetings will be held to review and discuss the population data, to discuss and compile information on the habitat treatments completed, as well as to discuss any new information regarding sage-grouse and their habitats. Annual meetings will also serve as a forum to discuss and develop a yearly Annual Work Plan for the Eagle/South Routt Greater Sage-Grouse Work Group. The CDOW will provide the Annual Work Plans as well as a yearly status report detailing management efforts relating to sage-grouse to the USFWS.

Goal:	Objectives:	Actions:	Who:	When:
Continue to	1. Continue to	1a. Convene annual Work	CDOW	Beginning
foster	work within the	Group meetings.		2004
public/private	sage-grouse Work			
partnerships	Group context.	1b. Develop yearly Annual	Work Group	Beginning
to benefit		Work Plan outlining planned		2005
sage-grouse,		efforts to benefit sage-grouse.		
monitor and				
evaluate such	2. Use the	2a. Monitor the effects of	CDOW,	Ongoing
actions, share	concepts of	treatments to benefit sage-	BLM, Work	
information	Adaptive	grouse.	Group	
relating to	Management to			
sage-grouse,	maximize	2b. Integrate monitoring	CDOW,	Ongoing
and provide	understanding and	results to modify management	BLM, Work	
pertinent	insure that efforts	actions as necessary.	Group	
information	will benefit sage-			
to the	grouse.			
USFWS.				
	3. Document	3a. Communicate	Work Group	Ongoing

Conservation Actions Relating to Monitoring and Evaluation

management actions completed to benefit sage- grouse.	management actions and results to other members of the Work Group.3b. Develop GIS database to document sagebrush habitat treatments in the area.	CDOW	Beginning 2004
	3c. Provide outreach to new and current landowners to increase awareness of the local Conservation Plan and best management practices.	CSU Extension, CDOW, NRCS, Work Group, Conservation Districts	Ongoing
4. Document other impacts (positive and negative) to sage-grouse habitat as part of an overall habitat assessment.	4a. Work with Routt and Eagle counties to be proactive in land-use planning (for the benefit of sage-grouse) and monitor land-use changes in the area.	CDOW, County Planners, Land Trusts	Ongoing
5. Provide documentation of Work Group efforts to benefit sage-grouse and their habitat.	5a. Provide annual status report to the USFWS.	CDOW	Beginning 2005

X. LITERATURE CITED AND OTHER REFERENCES

- Anderson, J. E., and K. E. Holte. 1981. Vegetation development over 25 years without grazing on sagebrush-dominated rangeland in southeastern Idaho. Journal of Range Management 34:25-29.
- Anderson, J. E., and R. S. Inouye. 2001. Landscape-scale changes in plant species abundance and biodiversity of a sagebrush steppe over 45 years. Ecological Monographs 71:531-536.
- Apa, A. D. 1998. Habitat use and movements of sympatric sage and Columbian sharp-tailed grouse in southeastern Idaho. Dissertation, University of Idaho, Moscow, ID.
- Apa, A. D. Unpublished data. Colorado Division of Wildlife, Grand Junction, CO.
- Autenrieth, R. E. 1981. Sage grouse management in Idaho. Department of Fish and Game, Wildlife Bulletin 9, Boise, ID.
- Barber, T. A. 1968. Function of the cecal microflora in Sage Grouse nutrition. M. S. Thesis, Colorado State University, Fort Collins, CO.

- Barnett, J. K. 1992. Diet and nutrition of female sage grouse during the pre-laying period. M. S. Thesis, Oregon State University, Corvallis, OR.
- Barnett, J. K., and J. A. Crawford. 1994. Pre-laying nutrition of sage grouse hens in Oregon. Journal of Range Management 47:114-118.
- Batterson, W. M. and W. B. Morse. 1948. Oregon sage grouse. Oregon Fauna Series 1. Oregon Game Commission, Portland, OR.
- Bean, R. W. 1941. Life history studies of the sage grouse (*Centrocercus urophasianus*) in Clark County, Idaho. B. S. Thesis. Utah State College, Logan, UT.
- Beck, J. L., and D. L. Mitchell. 2000. Influences of livestock grazing on sage grouse habitat. Wildlife Society Bulletin 28:993-1002.
- Beck, T. D. I. 1975. Attributes of a wintering population of sage grouse, North Park, Colorado. Thesis, Colorado State University, Fort Collins, CO.
- Beck, T. D. I. 1977. Sage grouse flock characteristics and habitat selection during winter. Journal of Wildlife Management 41:18-26.
- Beck, T. D. I., and C. E. Braun. 1978. Weights of Colorado Sage Grouse. Condor 80:241-243.
- Bergerud, A. T. 1988. Population ecology of North American grouse. Pages 578-648 in A. T. Bergerud and M. W. Gratson, editors. Adaptive strategies and population ecology of northern grouse. University of Minnesota, Minneapolis, MN.
- Berry, J. D., and R. L. Eng. 1985. Interseasonal movements and fidelity to seasonal use areas by female sage grouse. Journal of Wildlife Management 49:237-240.
- Boyce, M. S. 1990. The red queen visits sage grouse leks. American Zoologist 30:263-270.
- Bradbury, J. W., R. M. Gibson, and I. M. Tsai. 1986. Hotspots and the evolution of leks. Animal Behavior 34:1694-1709.
- Bradbury, J. W., and R. M. Gibson. 1983. Leks and mate choice. Pages 109-138 *in* P. Bateson, editor. Mate Choice. Cambridge University Press, Cambridge.
- Bradbury, J. W., R. M. Gibson, C. E. McCarthy, and S. L. Vehrencamp. 1989a. Dispersion of displaying male sage grouse. II. The role of female dispersion. Behavioral Ecology and Sociobiology 24:15-24.
- Bradbury, J. W., S. L. Vehrencamp, and R. M. Gibson. 1989b. Dispersion of displaying male sage grouse. I. Patterns of temporal variation. Behavioral Ecology and Sociobiology 24: 1-14.
- Braun, C. E. 1995. Distribution and status of sage grouse in Colorado. Prairie Naturalist 27:1-9.
- Braun, C. E. 1998. Sage grouse declines in Western North America: What are the problems? Proceedings of the Western Association of State Fish and Wildlife Agencies 78:139-156.
- Braun, C. E., T. Britt, and R. O. Wallestad. 1977. Guidelines for maintenance of sage grouse habitats. Wildlife Society Bulletin 5:99-106.
- Cassidy, K. M., and C. E. Grue. 2000. The role of private and public lands in conservation of at-risk vertebrates in Washington State. Wildlife Society Bulletin 28:1060-1076.
- Colorado Climate Center. 1984. Colorado Average Annual Precipitation Map, 1951-1980.
- Connelly, J. W., Jr. 1982. An ecological study of sage grouse in southeastern Idaho. Dissertation, Washington State University, Pullman, WA
- Connelly, J. W., W. J. Arthur, and O. D. Markham. 1981. Sage grouse leks on recently disturbed sites. Journal of Range Management 52:153-154.
- Connelly, J. W., and W.J. Markham. 1983. Movements and radionuclide concentrations of sage grouse in southeastern Idaho. Journal of Wildlife Management 47:169-177.
- Connelly, J. W., H. W. Browers, and R. J. Gates. 1988. Seasonal movements of sage grouse in

southeastern Idaho. Journal of Wildlife Management 52:116-122.

- Connelly, J. W., W. L. Wakkinen, A. D. Apa, and K. P. Reese. 1991. Sage grouse use of nest sites in southeastern Idaho. Journal of Wildlife Management 55:521-524.
- Connelly, J. W., R. A. Fischer, A. D. Apa, K. P. Reese, and W. L. Wakkinen. 1993. Renesting of sage grouse in southeastern Idaho. Condor 95:1041-1043.
- Connelly, J. W., K. P. Reese, W. L. Wakkinen, M. D. Robertson, and R. A. Fischer. 1994. Sage grouse ecology. Study I: Sage grouse response to a controlled burn. Idaho Department of Fish and Game, Boise, ID.
- Connelly, J. W., M. A. Schroeder, A. R. Sands, and C. E. Braun. 2000. Guidelines to manage sage grouse populations and their habitats. Wildlife Society Bulletin 28:967-985.
- Crawford, J. A., R. A. Olson, N. E. West, J. C. Mosely, M. A. Schroeder, T. D. Whitson, R. F. Miller, M. A. Gregg, and C. S. Boyd. 2004. *Synthesis Paper*: Ecology and management of sage-grouse and sage-grouse habitat. Journal of Range Management 57:2-19.
- Dingman, J. D. 1980. Characteristics of Sage Grouse leks, North Park, Colorado. M. S. Thesis, University of Denver, Denver, CO.
- Drut, M. S. 1994. Status of sage grouse with emphasis on populations in Oregon and Washington. Audubon Society of Portland, Portland, OR.
- Drut, M. S., J. A. Crawford, and M. A. Gregg. 1994a. Brood habitat use by sage grouse in Oregon. Great Basin Naturalist 54:170-176.
- Drut, M. S., W. H. Pyle, and J. A. Crawford. 1994b. Diets and food selection of sage grouse chicks in Oregon. Journal of Range Management 47:90-93.
- Dunn, P. O., and C. E. Braun. 1985. Natal dispersal and lek fidelity of sage grouse. Auk 102:621-627.
- Dunn, P. O., and C. E. Braun. 1986. Summer habitat use by adult female and juvenile sage grouse. Journal of Wildlife Management 50:228-235.
- Eng, R. L. 1963. Observations on the breeding biology of male sage grouse. Journal of Wildlife Management 27:841-846.
- Fischer, R. A. 1994. The effects of prescribed fire on the ecology of migratory sage grouse in southeastern Idaho. Dissertation, University of Idaho, Moscow, ID.
- Fischer, R. A., A. D. Apa, and J. W. Connelly. 1993. Nesting area fidelity of sage grouse in southeastern Idaho. Condor 95:1038-1041.
- Fischer, R. A., K. P. Reese, and J. W. Connelly. 1996a. An investigation on fire effects within xeric sage grouse habitat. Journal of Range Management 49:194-198.
- Fischer, R. A., K. P. Reese, and J. W. Connelly. 1996b. Influence of vegetal moisture content and nest fate on timing of female sage grouse migration. Condor 98:868-872.
- Fischer, R. A., W. L. Wakkinen, K. P. Reese, and J. W. Connelly. 1997. Effects of prescribed fire on movements of female Sage Grouse from breeding to summer ranges. Wilson Bulletin 109:82-91.
- Fitzgerald, J. P., C. A. Meaney, and D. M. Armstrong. 1994. Mammals of Colorado. Denver Museum of Natural History, Denver, CO.
- Flinders, J. T. 1999. Restoration of sage grouse in Strawberry Valley, Utah, 1998-99 report. Utah Reclamation Mitigation and Conservation Commission, Progress Report. Brigham Young University, Provo, UT.
- Franklin, I. R. 1980. Evolutionary change in small populations. Pages 135-149 in M. E. Soule and B. A. Wilcox, editors. Conservation Biology. Sinauer Associates, Inc., Sunderland, MA.
- Gates, R. J. 1983. Sage grouse, lagomorph, and pronghorn use of a sagebrush grassland burn site on the Idaho National Engineering Laboratory. Thesis, Montana State University,

Bozeman, MT.

- Gates, R. J. 1985. Observations of the formation of a sage grouse lek. Wilson Bulletin 97:219-221.
- Gibson, R. M. 1992. Lek formation in sage grouse: the effect of female choice on male territory settlement. Animal Behavior 43:443-450.
- Gibson, R. M. 1996. A re-evaluation of hotspot settlement in lekking sage grouse. Animal Behavior 52:993-1005.
- Gibson, R. M., and J. W. Bradbury. 1985. Sexual selection in lekking Sage Grouse: phenotypic correlates of male mating success. Behavioral and Ecological Sociobiology 18:117-123.
- Gibson, R. M., and J. W. Bradbury. 1986. Male and female mating strategies on sage grouse leks. Pages 379-398 *in* D. I. Rubenstein and R. W. Wrangham, editors. Ecological aspects of social evolution. Princeton University Press, Princeton, NJ.
- Gibson, R. M., J. W. Bradbury, and S. L. Vehrencamp. 1991. Mate choice in lekking sage grouse revisited: the roles of vocal display, female site fidelity, and copying. Behavioral Ecology 2:165-180.
- Gibson, R. M., C. E. Taylor, and D. R. Jefferson. 1990. Lek formation by female choice: a simulation study. Behavioral Ecology 1:36-42.
- Giezentanner, K. I. and W. H. Clark. 1974. The use of western harvester ant mounds as strutting locations by Sage Grouse. Condor 76:218-219.
- Gill, R. B. 1965. Distribution and abundance of a population of Sage Grouse in North Park, Colorado. M. S. Thesis, Colorado State University, Fort Collins, CO.
- Girard, G. L. 1937. Life history, habits, and food of the sage grouse, *Centrocercus urophasianus* Bonaparte. University of Wyoming Publications 3:1-56.
- Gray, G. M. 1967. An ecological study of sage grouse broods with reference to nesting, movements, food habits, and sagebrush strip spraying in the Medicine Lodge drainage. Clark County, Idaho. M. S. Thesis. University of Idaho, Moscow, ID.
- Gregg, M. A. 1991. Use and selection of nesting habitat by sage grouse in Oregon. Thesis, Oregon State University, Corvallis, OR.
- Gregg, M. A., J. A. Crawford, M. S. Drut, and A. K. DeLong. 1994. Vegetational cover and predation of sage grouse nests in Oregon. Journal of Wildlife Management 58:162-166.
- Griner, L. A. 1939. A study of the sage grouse (*Centrocercus urophasianus*), with special reference to life history, habitat requirements, and numbers and distribution. M.S. Thesis, Utah State Agricultural College Library, Logan, UT.
- Gunnison Sage Grouse Working Group. 1997. Gunnison sage grouse conservation plan. Gunnison Basin Colorado.
- Hanna, W. C. 1936. Sage grouse breeding in California. Condor 38:38
- Hartzler, J. E. 1972. An analysis of sage grouse lek behavior. Dissertation. University of Montana, Missoula, MT
- Hartzler, J. E., and D. A. Jenni. 1988. Mate choice by female sage grouse. Pages 240-269 *in* A. T. Bergerud and M. W. Gratson, editors. Adaptive strategies and population ecology of northern grouse. University of Minnesota Press, Minneapolis, MN.
- Hausleitner, D. 2003. Population dynamics, habitat use, and movements of greater sagegrouse in Moffat County, Colorado. M.S. Thesis. University of Idaho. Moscow, ID.
- Hironaka, M., M. A. Forsberg, and A. H. Winward. 1983. Sagebrush-grass habitat types of southern Idaho. Idaho Forest and Wildlife and Range Experiment Station, Bulletin 35, Moscow, ID.
- Hjorth, I. 1970. Reproductive behavior in Tetraonidae with special references to males.

Viltrevy 7:381-587

- Hoffman, D. M. 1979. Investigations of the distribution and status of sagebrush and sage grouse in the Moffat County area. Colorado Division of Wildlife. Job Final Report, Project W-37-R-32, Game Bird Survey. Work Plan 3, Job 10. State of Colorado. Pages 95-161.
- Hulet, B. V. 1983. Selected responses of sage grouse to prescribed fire, predation, and grazing by domestic sheep in southeastern Idaho. Thesis, Brigham Young University, Provo, UT.
- Hupp, J. W. 1987. Sage grouse resource exploitation and endogenous reserves in Colorado. Dissertation., Colorado State University, Fort Collins, CO.
- Hupp, J. W., and C. E. Braun. 1989. Topographic distribution of sage grouse foraging in winter. Journal of Wildlife Management 53:823-829.
- Johnson, G. D., and M. S. Boyce. 1990. Feeding trials with insects in the diet of sage grouse chicks. Journal of Wildlife Management 54:89-91.
- Johnson, L. L., and M. S. Boyce. 1991. Female choice of males with low parasite loads in sage grouse. Pages 377-388 in J. E. Loye and M. Zuk, editors. Bird-Parasite interactions: ecology, evolution, and behaviour. Oxford Ornithology Series, 2, Oxford University Press, Oxford.
- June, J. W. 1963. Wyoming sage grouse population measurement. Proceedings of the Western Association of State Fish and Game and Fish Commissioners 43:206-211.
- Keister, G. P., and M. J. Willis. 1986. Habitat selection and success of sage grouse hens while nesting and brooding. Oregon Deptartment of Fish and Wildlife, Progress Report W-87-R-2, Subproject 285, Portland, OR.
- Klebenow, D. A. 1969. Sage grouse nesting and brood habitat in Idaho. Journal of Wildlife Management 33:649-662.
- Klebenow, D. A. and G. M. Gray. 1968. Food habits of juvenile sage grouse. Journal of Range Management 20:206-213.
- Klott, J. H., and F. G. Lindzey. 1989. Comparison of sage and sharp-tailed grouse leks in south central Wyoming. Great Basin Naturalist 49:275-278.
- Klott, J. H., and F. G. Lindzey. 1990. Brood habitats of sympatric sage grouse and Columbian sharp-tailed grouse in Wyoming. Journal of Wildlife Management 54:84-88.
- Knowlton, G. F., and H. F. Thornely. 1942. Insect food of the sage grouse. Journal of Economic Entomology 35:107-108.
- Leach, H. R., and B. M. Browning. 1958. A note on the food of sage grouse of the Madeline Plains area of California. California Fish and Game 44:73-76.
- Leach, H. R., and A. L. Hensley. 1954. The sage grouse in California, with special reference to food habits. California Fish and Game 40:385-394.
- Lumsden, G. H. 1968. The displays of the sage grouse. Ontario Department of Lands and Forests, Toronto. Res. Rep. 83.
- Lyon, A. G. 2000. The potential effects of natural gas development on sage grouse (Centrocercus urophasianus) near Pinedale, Wyoming. Thesis, University of Wyoming, Laramie, WY.
- Martin, N. S. 1970. Sagebrush control related to habitat and sage grouse occurrence. Journal of Wildlife Management 34:313-320.
- Miller, R. F., T. J. Svejcar, and N. E. West. 1994. Implications of livestock grazing in the Intermountain Sagebrush Region: Plant composition. Pages 101-146 in M. Vavra, W.A. Laycock, and R.D. Piper, editors. Ecological implications of livestock herbivory in the

West. Society for Range Management. Denver, CO.

- Miller, R. F., and L. E. Eddleman. 1997. Temporal and spatial changes of sage grouse *Centrocercus urophasianus* habitat in the sagebrush ecosystem. Wildlife Biology 3:273.
- Miller, R. F., and J. A. Rose. 1999. Fire history and western juniper encroachment in sagebrush steppe. Journal of Range Management 52:550-559.
- Miller, R. F., C. Baisan, J. A. Rose, and D. Pacioretty. 2001. Pre and post settlement fire regimes in mountain big sagebrush and aspen: The Northwest Great Basin. Final Report National Interagency Fire Center. http://fresc.usgs.gov/products/papers/fr-nifc.pdf
- Moos, L. M. 1941. Sage hen eats grasshoppers. Auk 68:255.
- Myers, O. B. 1992. Sage grouse habitat enhancement: effects of sagebrush fertilization. Dissertation, Colorado State University, Fort Collins, CO.
- Patterson, R. L. 1952. The sage grouse in Wyoming. Sage Books, Denver, CO.
- Petersen, B. E. 1980. Breeding and nesting ecology of female Sage Grouse in North Park, Colorado. M. S. thesis, Colorado State University, Fort Collins.
- Peterson, J. G. 1970. The food habits and summer distribution of juvenile sage grouse in central Montana. Journal of Wildlife Management 34:147-155.
- Phillips, J. B. 1990. Lek behaviour in birds: Do displaying males reduce nest predation? Animal Behavior 39:555-565.
- Piper, R.D. 1994. Ecological implications of livestock grazing. Pages 177-211 *in* M. Vavra, W.A. Laycock, and R.D. Piper, editors. Ecological implications of livestock herbivory in the West. Society for Range Management. Denver, CO.
- Pyle, W. H., and J. A. Crawford. 1996. Availability of foods of sage grouse chicks following prescribed fire in sagebrush-bitterbrush. Journal of Range Management 49:320-324.
- Rasmussen, D. I., and L. A. Griner. 1938. Life history and management studies of the sage grouse in Utah, with special reference to nesting and feeding habits. Transactions of the North American Wildlife Conference 3:852-864.
- Remington, T. E., and C. E. Braun. 1985. Sage grouse food selection in winter, North Park, Colorado. Journal of Wildlife Management 49:1055-1061.
- Remington, T. E., and C. E. Braun. 1988. Carcass composition and energy reserves of sage grouse during winter. Condor 90:15-19.
- Robertson, J. H. 1971. Changes on grass-shrub range in Nevada ungrazed for 30 years. Journal of Range Management 24:397-400.
- Robertson, M. D. 1991. Winter ecology of migratory sage grouse and associated effects of prescribed fire in southeastern Idaho. Thesis, University of Idaho, Moscow, ID.
- Rogers, G. E. 1964. Sage grouse investigations in Colorado. Colorado Game, Fish and Parks Department, Technical Publication 16, Denver, CO.
- Savage, D. E. 1968. The relationship of sage grouse to upland meadows in Nevada. M. S. thesis, University of Nevada, Reno, NV.
- Savage, D. E. 1969. Relation of sage grouse to upland meadows in Nevada. Nevada Fish and Game Commission, Job Completion Report, Project W-39-R-9, Job 12, Reno, NV.
- Schneider, J. W., and C. E. Braun. 1991. Movements and habitat use by sage grouse, Eagle County, Colorado, March-August 1991. Colorado Division of Wildlife, unpublished report, Fort Collins, CO.
- Schoenberg, T. J. 1982. Sage grouse movements and habitat selection in North Park, Colorado. Thesis, Colorado State University, Fort Collins, CO.
- Schroeder, M. A. 1995. Productivity and habitat use of sage grouse in north-central Washington. Washington Department of Fish and Wildlife, Job Progress Report Project

W-96-R, Olympia, WA.

- Schroeder, M. A. 1997. Unusually high reproductive effort by sage grouse in a fragmented habitat in north-central Washington. Condor 99:933-941.
- Schroeder, M. A., J. R. Young, and C. E. Braun. 1999. Sage grouse (Centrocercus urophasianus). The birds of North America, No. 425. The Birds of North America, Philadelphia, PA.
- Schroeder, M. A. and R. K. Baydack. 2001. Predation and the management of prairie grouse. Wildlife Society Bulletin 29:24-32.
- Schroeder, M. A., C. L. Aldridge, A. D. Apa, J. R. Bohne, C. E. Braun, S. D. Bunnell, J. W.
 Connelly, P. A. Diebert, S. C. Gardner, M. A. Hilliard, G. D. Kobriger, S. M. McAdam,
 C. W. McCarthy, J. J. McCarthy, D. L. Mitchell, E. V. Rickerson, and S. J. Stiver. 2004.
 Distribution of Sage-Grouse in North America. Condor 106:363-376.
- Scott, J. W. 1942. Mating behavior of the sage grouse. Auk 59:477-498.
- Soule, M. E. 1980. Conservation biology: an evolutionary-ecological perspective. Sinauer Associates, Sunderland, MA.
- Sveum, C. M., W. D. Edge, and J. A. Crawford. 1998a. Nesting habitat selection by sage grouse in south-central Washington. Journal of Range Management 51: 265-269.
- Sveum, C. M., J. A. Crawford, and W. D. Edge. 1998b. Use and selection of brood-rearing habitat by sage grouse in south-central Washington. Great Basin Naturalist 58: 344-351.
- Swenson, J. E. 1986. Differential survival by sex in juvenile Sage Grouse and Gray Partridge. Ornis Scand. 17:14-17.
- Tate, J., Jr., M. S. Boyce, and T. R. Smith. 1979. Response of sage grouse to artificially created display ground. Pages 464-468 in G. A. Swanson, technical coordinator. The mitigation symposium: a national workshop on mitigating losses of fish and wildlife habitats. United States Department of Agriculture, Forest Service, General Technical Report RM-65, Fort Collins, CO.
- Tisdale, E. W., and M. Hironaka. 1981. The sagebrush-grass region: a review of the ecological literature. Idaho Forest, Wildlife, and Range Experiment Station, Bulletin 33, Moscow, ID.
- Trueblood, W. R. 1954. The effect of grass reseeding in sagebrush lands on sage grouse populations. Thesis, Utah State Agricultural College, Logan, UT.
- Wakkinen, W. L. 1990. Nest site characteristics and spring-summer movements of migratory sage grouse in southeastern Idaho. Thesis, University of Idaho, Moscow, ID.
- Wakkinen, W. L., K. P. Reese, and J. W. Connelly. 1992. Sage grouse nest locations in relation to leks. Journal of Wildlife Management 56:381-353.
- Wallestad, R. O. 1971. Summer movements and habitat use by sage grouse in central Montana. Journal of Wildlife Management 35:129-136.
- Wallestad, R. O. 1975. Life history and habitat requirements of sage grouse in central Montana. Montana Department of Fish, Game, and Parks, Helena, MT.
- Wallestad, R. O., and D. B. Pyrah. 1974. Breeding season movements and habitat selection of male sage grouse. Journal of Wildlife Management 38:630-633.
- Wallestad, R. O., and P. Schladweiler. 1974. Breeding season movements and habitat selection of male sage grouse. Journal of Wildlife Management 38:634-637.
- Wallestad, R. O., J. G. Peterson, and R. L. Eng. 1975. Foods of adult sage grouse in central Montana. Journal of Wildlife Management 39:628-630.
- Walsh, D. P., G. C. White, T. E. Remington, and D. C. Bowden. 2004. Evaluation of the lek count index for greater sage-grouse. Wildlife Society Bulletin 32:56-68.
- Welch, B. L., J. C. Pederson, and R. L. Rodriquez. 1988. Selection of big sagebrush by sage

grouse. Great Basin Naturalist 48:274-279.

- Welch, B. L., F. J. Wagstaff, and J. A. Roberson. 1991. Preference of wintering sage grouse for big sagebrush. Journal of Range Management 44:462-465.
- West, N. E., F. D. Provenza, P. S. Johnson, and K. M. Owens. 1984. Vegetation change after 13 years of livestock grazing exclusion on sagebrush semi-arid desert in West Central Utah. Journal of Range Management 37:262-264.
- Wiley, R. H., Jr. 1973a. The strut display of male sage grouse: A "fixed" action pattern. Behavior 47:129-152.
- Wiley, R. H., Jr. 1973b. Territoriality and non-random mating in the sage grouse, *Centrocercus urophasianus*. Animal Behavior Monographs 6:87-169.
- Wiley, R.H. 1974. Evolution of social organization and life-history patterns among grouse. Quarterly Rev. Biol. 49:201-227.
- Wiley, R. H., Jr. 1978. The lek mating system of the sage grouse. Scientific Amererican 238:114-125.
- Zablan, M.A. 1993. Evaluation of sage grouse banding program in North Park, Colorado. M. S. Thesis, Colorado State University, Fort Collins, CO.
- Zablan, M. A., C. E. Braun, and G. C. White. 2003. Estimation of greater sage-grouse survival in North Park, Colorado. Journal of Wildlife Management 67:144-154.



XI. GLOSSARY

Canopy Cover - The percentage of ground covered by a vertical projection of the outermost perimeter of the natural spread of foliage of plants. Small openings within the canopy are included.

Chronic wasting disease - a fatal neurological disease found in deer and elk. It belongs to a family of diseases known as transmissible spongiform encephalopathies or prion diseases. The disease attacks the brains of infected deer and elk, causing the animals to become emaciated, display abnormal behavior, lose bodily functions and die. Besides being found in wild deer and elk, the disease has been found in captive deer and elk in eight states and two Canadian provinces.

DAU Plan – "Data Analysis Unit Plan," also known as a herd management plan. The purpose of a herd management plan is to provide objectives for managing a big game species in a specific geographic area. These objectives are based on biology, as well as the desires of landowners, residents, land management agencies and other interested publics. Herd management plans must ultimately be approved by the Colorado Wildlife Commission and are reviewed every 5 to 10 years and changes are made if warranted. A traditional herd management plan contains two primary goals: the number of animals the area should contain and the sex ratio of males to females in that herd. Most population estimates are derived using computer model simulations that involve estimations for mortality rates, hunter harvest, wounding loss and annual production. These simulations are then adjusted to align on measured post-hunting season age and sex ratio classification counts.

Distribution Lines - the portion of the electric power line system used, or capable of being used, in serving the ultimate consumer. The voltage on distributions lines is usually less than 69kV.

Ecological Site - A kind of land which differs from other kinds of land, in its potential natural community and physical site characteristics and, thus, differs also in its ability to produce vegetation and in its response to management.

Ecological Status - The present state of vegetation and soil protection of an ecological site in relation to the potential natural community (PNC) for the site. The vegetation rating is an expression of the relative extent to which the kinds, proportions and amounts of plants in a community resemble that of the potential natural community. The four ecological status classes correspond to 0-25, 26-50, 51-75, or 76-100% similarity to the PNC and are called <u>early seral</u>, <u>mid seral</u>, <u>late seral</u>, and <u>PNC</u>, respectively. Soil status is a measure of present vegetation and litter cover relative to the amount of cover needed on the site to prevent accelerated erosion.

Integrated Weed Management - a strategy using a comprehensive, interdisciplinary approach to weed management. The purpose of integrated weed management (IWM) is to achieve healthy and productive natural and agricultural ecosystems through a balanced program. This program includes, but is not limited to, education, prevention measures, and good stewardship and control methods.

Lek - An arena where male sage-grouse display for the purpose of gaining breeding territories and attracting females. These arenas are usually open areas with short vegetation within

sagebrush habitats, usually on broad ridges, benches, or valley floors where visibility and hearing acuity are excellent.

Lek Area - The geographic area that includes all closely allied lek sites within 1 mile. This geographic area is usually stable overtime.

Lek Count -The high count of males from all lek sites on the same day; which are taken at 7-10 day intervals between late March and mid May.

Lek Site - A particular site where sage-grouse gather for display and mating in spring (Mar-May). The actual site used can vary daily, seasonally, and yearly.

Noxious Weeds - Non-native plant species which have been introduced into an environment with few, if any, natural biological controls, thus giving them a distinct competitive advantage in dominating and crowding out native plant species. They have the ability to dominate plant communities to the extent plant diversity and ecosystem integrity is threatened. Noxious weeds are aggressive, spread rapidly, possess a unique ability to reproduce profusely, and resist control.

Population Model - Most elk and deer population estimates are derived using computer model simulations that involve estimations for mortality rates, hunter harvest, wounding loss and annual production. These simulations are then adjusted to align on measured post-hunting season age and sex ratio classification counts.

Potential Natural Plant Community (PNC) - The biotic community that would become established if all successional sequences were completed without interference by man under the present environmental conditions. The potential natural plant community of an ecological site is the assumed end point of natural succession for that site in the absence of disturbances and physical site deterioration. It is the plant community that is best adapted to a unique combination of environmental factors and that is in dynamic equilibrium with the environment. Natural disturbances, such as drought, wild fires, grazing by native fauna, and insects are inherent in the development of any natural plant communities.

Sagebrush - As referred to in this plan, includes the following species: **Basin Big** - Artemisia tridentata tridentata; **Mountain Big** - Artemisia tridentata vaseyana; **Wyoming Big** - Artemisia tridentata wyomingensis; and **Black** - Artemisia nova.

Strutting Ground - See Lek.

Transmission Lines - the portion of the electric power line system used, or capable of being used, to transfer electrical energy from the generating source to the facility or substation for distribution at a nominal voltage of less than 69kV.

Uncommon - A term used by bird watchers, in reference to sightings or observations and may be defined as seeing sage-grouse or recent sign 20% of the time in the field in suitable habitat, for example one in five days.

XII. APPENDICES:

Appendix A: List of Work Group Participants

Note: The participants included below are those people who attended one or more meetings or indicated interest in receiving Work Group mailings.

<u>NAME</u>

AFFILIATION

VERNALBERTSONLANDOWNERTRANKALBERTSONLANDOWNERTONYAPACDOWTOMBACKHUS4 EAGLE RANCHBLAIRBAKKENLANDOWNERTOMBOWERSCLAITCLAITBRAUNGROUSE INC.RONBRAVEJOHNJOHNBRIDGESWESTERN AREA POWER ADMINISTRATIONDICKBROOKSINTERESTED INDIVIDUALSUZYBRUCELANDOWNERGERIBRUGESWESTERN AREA POWER ADMINISTRATIONVINCECARNAHANEELLIECARNAHANEILARRYCLANTONKCEL ENERGYILARRYCLANTONXCEL ENERGYRICHARDCLYNCKELANDOWNERCHNJSCOLLINSRANCH MANAGERSTEVECONLINSIBBCODEINISDAVIDSONUSDA - NRCS EAGLE COUNTYHANKDE GANAHLLANDOWNERDOUGDECOSTAJOHNJOHNELLISONROUTT COUNTY COMMISSIONERLARKFEMELHANDOWNERDAVIDSONUSDA - NRCS EAGLE COUNTYHANKDE GANAHLLANDOWNERDOUGDECOSTAJOHNONERMIKEGALLAGHERHANGOWIERMIKKFEMELHANGDANELLISONROUTT COUNTY COMMISSIONERLICKFISHERSTEAMBOAT BOARD OF REALTORSTOMFRESQUESBLM - GLENWOOD SPRINGS FIELD OFFICEMIKEGALLAGHEREAGLE COUNTY COMMISSIONERLIZAGRAHAMCDOW <th></th> <th></th> <th></th>			
TONYAPACDOWTOMBACKHUS4 EAGLE RANCHTOMBACKENLANDOWNERTOMBOWERSCLAITTOMBRAVEGOUSE INC.JOHNBRIDGESWESTERN AREA POWER ADMINISTRATIONDICKBROOKSINTERESTED INDIVIDUALSUZYBRUCELANDOWNERGERIBRUGGINKECO-TRAILSWINCECARVLECO-TRAILSMEAGHANCASTORGRAND RIVER CONSULTANTSMIKECHAMASInterestrep INDIVIDUALLARRYCLAXTONXCEL ENERGYRICHARDCLYNCKELANDOWNERCINDYCOHAGENEAGLE VALLEY LAND TRUSTCINDYCOLLINSRANCH MANAGERSTEVECONLINSIBBCODEGNJAVIDSONUSDA - NRCS EAGLE COUNTYHANKDE GANAHLLANDOWNERDOUGDECOSTAUSFS - EAGLE RANGER DISTRICTJOEDOERRUSFS - EAGLE RANGER DISTRICTJOEDOERRUSFS - EAGLE RANGER DISTRICTWALTDORMANHOLY CROSS ENERGYKIRKEBERLLANDOWNERRICKFISHERSTEAMBOAT BOAD OF REALTORSRICKFISHERSTEAMBOAT BOAD OF REALTORSRICKFISHERCONUNERSRUSSGEHLBUNKES OWNERLIZAGRAHAMCDOWPATRICIAHAMNONHANDOWNERLIZAGRAHAMCDOWANNHANENEYAMPA VALLEY ELECTRICJOANHARRISOYAMPA VALLEY RANCH <td>VERN</td> <td>ALBERTSON</td> <td>LANDOWNER</td>	VERN	ALBERTSON	LANDOWNER
TOMBACKHUS4 EAGLE RANCHBLAIRBAKKENLANDOWNERTOMBOWERSCLAITBRAUNGROUSE INC.RONBRAVEJOHNBRIDGESWESTERN AREA POWER ADMINISTRATIONJOLKBROOKSINTERESTED INDIVIDUALSUZYBRUGELANDOWNERGERIBRUGGINKVINCELILECARNAHANCO-TRAILSHELGECARNAHANCO-TRAILSKIKECHAMASCIANTONLARRYCLASTORGRAND RIVER CONSULTANTSMIKECHAMASCIANTONLARRYCLASTONSIBECOCINDYCOHAGENEAGLE VALLEY LAND TRUSTCHRISCOULINSRANCH MANAGERSTEVECONLINSIBBCODEINNSDAVIDSONUSDA - NRCS EAGLE COUNTYHANKDE GANAHLLANDOWNERDOUGDECRRUSFS - EAGLE RANGER DISTRICTWALTDORRAUSFS - EAGLE RANGER DISTRICTWALTDORMANHOLY CROSS ENERGYKIKKEBERICULARKLANDSIEDONCOMINSIONERCLARKEILISONROUTT COUNTY COMMISSIONERRICKFISHERSTEAMBOAT BOARD OF REALTORSRICKGRIALANDOWNERRUSSGEHLBUJNERS OWNERRUSSGEHLBUSINESS OWNERRUSSGEHLMENCHJOANHARNEDYAMPA VALLEY ELECTRICJOANHARNENYAMPA VALLEY ELECTRICJOANHARNENYAMPA VALLEY RANCH			
BLAIRBAKKENLANDOWNERTOMBOWERSGROUSE INC.CLAITBRAUNGROUSE INC.RONBRAVEJOHNJOHNBRIDGESWESTERN AREA POWER ADMINISTRATIONDICKBROCKSINTERESTED INDIVIDUALSUZYBRUCELANDOWNERGERIBRUGGINKUNCEVINCECARNAHANECO-TRAILSELLIECARVIECO-TRAILSMEAGHANCASTORGRAND RIVER CONSULTANTSMIKECHAMASIANDOWNERLARRYCLAXTONXCEL ENERGYRICHARDCLYNCKELANDOWNERCINDYCOHAGENEAGLE VALLEY LAND TRUSTCHRISCOLLINSRANCH MANAGERSTEVECONLINSIBBCODENNISDAVIDSONUSDA - NRCS EAGLE COUNTYJOEDOERNUSFS - EAGLE RANGER DISTRICTJOEDOERNUSFS - EAGLE RANGER DISTRICTJOANBERLIANDOWNERCLARKEBELIANDOWNERRICKFISHERSTEAMBOAT BOARD OF REALTORSMIKEGALLSONMOTORIZED RECRATIONWENDYFISHERSTEAMBOAT BOARD OF REALTORSBID/KIPGATESLANDOWNERRUSSGEHLBUSINESS OWNERBID/KIPGATESLANDOWNERBID/KIPGATESLANDOWNERBID/KIPGATESLANDOWNERJOANHANKENYAMPA VALLEY ELECTRICJOANHARRISNITERESTED INDIVIDUALJOANHARRISNYAMPA VALLEY RANCH			
TOMBOWERSCLAITBRAUNGRUSE INC.RONBRAVEJOHNBRIDGESWESTERN AREA POWER ADMINISTRATIONDICKBROOKSINTERESTED INDIVIDUALSUZYBRUCELANDOWNERGERIBRUGGINKVINCECARNAHANEO-TRAILSMIKECARNAHANCASTORMEAGHANCASTORGRAND RIVER CONSULTANTSMIKECHAMASLARRYCLAXTONXCEL ENERGYRICHARDCLYNCKELANDOWNERCINDYCOHAGENEAGLE VALLEY LAND TRUSTCHRISCOLLINSRANCH MANAGERSTEVECONLINSIBEOODENNISDAVIDSONUSDA - NRCS EAGLE COUNTYHANKDE GANAHLLANDOWNERDOUGDECOSTAJOEDOERRUSTS - EAGLE RANGER DISTRICTWALTDORMANHOLY CROSS ENERGYKIRKEBERLCLARKFISHERSTEAMBOAT BOARD OF REALTORSTOMFISEQUESBLM - GLENWOOD SPRINGS FIELD OFFICEMIKEGALLAGHERLANDOWNERRUSSGEHLBUSINESS OWNERRUSSGEHLBUSINESS OWNERRUSSGEHLBUSINESS OWNERLIZAGRAHAMYAMPA VALLEY ELECTRICJOANHANSENYAMPA VALLEY ELECTRICJOANHANSENYAMPA VALLEY ELECTRICJOANHARRISONPINEY VALLEY RANCH			
CLAITBRAUNGROUSE INC.RONBRAVEJOHNBRIDGESJOHNBRIDGESDICKBROCKSINTERESTED INDIVIDUALSUZYBRUCELANDOWNERGERIBRUGGINKVINCECARNAHANELLIECARVLBELLIECARVICARNAHANCLAITONKIEKCHAMASCIATONXCEL ENERGYRICHARDCLYNCKELARRYCOHAGENCINDYCOHAGENCOHAGENEAGLE VALLEY LAND TRUSTCINDYCOLLINSRACH MANAGERSTEVECONLINDUGDECOSTAJOEDOERRUSFS - EAGLE RANGER DISTRICTWALTDORMANHOLY CONSTAKIRKEBERLDANELLISONRICKFISHERMIKEGALLAGHERSTEAMDAT BOARD OF REALTORSTOMFRESQUESBLM - GLENWOOD SPRINGS FIELD OFFICEMIKEGALLAGHERBLD/KIPGATESLIZAGRAHAMCOWPATRICIAHANNENVINGLANDOWNERCOMFRESQUESBLM - GLENWOOD SPRINGS FIELD OFFICEMIKEGALLAGHERBLD/KIPGATESLIZAGRAHAMCOWPATRICIAHANSENJOELHANSENJOELHANSENJOELHARRISJOELHARRISJOELHARRISJOEL			LANDOWNER
RONBRAVEJOHNBRIDGESWESTERN AREA POWER ADMINISTRATIONDICKBROOKSINTERESTED INDIVIDUALDUCKBRUGENLANDOWNERGERIBRUGGINKINTERESTED INDIVIDUALVINCECARNAHANECO-TRAILSELLECARVAGRAND RIVER CONSULTANTSMIKECHAMASSCEL ENERGYRICHARDCLAXTONCEL ENERGYRICHARDCLYNCKELANDOWNERCINDYCOHAGENEAGLE VALLEY LAND TRUSTCIRISCOLLINSRANCH MANAGERSTEVECONLINSIBBCODENNISDAVIDSONUSDA - NRCS EAGLE COUNTYHANKDE GANAHLLANDOWNERDOUGDECRUSTS - EAGLE RANGER DISTRICTWALTDORMANHOLY COSS ENERGYKIRKEBERLLANDOWNERRICKFISHERMOTORIZED RECRATIONWENDYFISHERSTEAMBOAT BOARD OF REALTORSTOMFESQUESBLM - GLENWOD SPRINGS FIELD OFFICEMIKEGALLAGHEREAGLE COUNTY COMMISSIONERRICKFISHERSTEAMBOAT BOARD OF REALTORSTOMFESQUESBLM - GLENWOD SPRINGS FIELD OFFICEMIKEGALLAGHEREAGLE COUNTY COMMISSIONERRUSSGEHLBUSINESS OWNERLIZAGAHAMCOWPATRICIAHANSENYAMPA VALLEY ELECTRICJOANHARNEDVALLBOARD OF REALTORSJOELHANSINPINEY VALLEY RANCH			CROUGE DIG
JOHNBRIDGESWESTERN AREA POWER ADMINISTRATIONDICKBROOKSINTERESTED INDIVIDUALSUZYBRUCELANDOWNERGERIBRUGGINKVINCECARNAHANECO-TRAILSHELLECARYLECO-TRAILSMEAGHANCASTORGRAND RIVER CONSULTANTSMIKECHAMASIANDOWNERLARRYCLAXTONXCEL ENERGYRICHARDCUYNCKELANDOWNERCINDYCOHAGENEAGLE VALLEY LAND TRUSTCHRISCOLLINSRANCH MANAGERSTEVECONLINSIBBCODENNISDAVIDSONUSDA – NRCS EAGLE COUNTYHANKDE GANAHLLANDOWNERDOUGDECOSTAISFS – EAGLE RANGER DISTRICTWALTDORMANHOLY CONST ENERGYKIRKEBERLIANDOWNERCLARKEWINGLANDOWNERCLARKFISHERMOTORIZED RECREATIONWENDYFISHERSTEAMBOAT BOARD OF REALTORSTOMFRESQUESBLM - GLENWOOD SPRINGS FIELD OFFICEMIKEGALLAGHEREAGLE COUNTY COMMISSIONERBUD/KIPGATESLANDOWNERSRUSSGEHLBUSINESS OWNERLIZAGRAHAMCOWPATRICIAHANSENYAMPA VALLEY ELECTRICJOANHARNEDVALLEONAD OF REALTORSJOELHANSENYAMPA VALLEY ELECTRICJOANHARNEDYAMPA VALLEY ELECTRICJOANHARNENYAMPA VALLEY ELECTRICJOANHARNENYAMPA VALLEY ELECTRIC <t< td=""><td></td><td></td><td>GROUSE INC.</td></t<>			GROUSE INC.
DICKBROOKSINTERESTED INDIVIDUALSUZYBRUCELANDOWNERGERIBRUGGINKVINCECARNAHANELLIECARYLECO-TRAILSMEAGHANCASTORGRAND RIVER CONSULTANTSMIKECHAMASLARRYCLAXTONXCEL ENERGYRICHARDCLYNCKELANDOWNERCINDYCOHAGENEAGLE VALLEY LAND TRUSTCINDYCOHAGENBIBGODENNISDAVIDSONUSDA - NRCS EAGLE COUNTYJOEDOERRUSDA - NRCS EAGLE COUNTYHANKDE GANAHLLANDOWNERDOUGDECOSTAUSTS - EAGLE RANGER DISTRICTWALTDORMANUSDA - NRCS EAGLE COUNTYMIKKEBERLIANDOWNERDANELLISONROUTT COUNTY COMMISSIONERCLARKEWINGLANDOWNERWENDYFISHERSTEAMBOAT BOARD OF REALTORSTOMFIESQUESBLM - GLEWOOD SPRINGS FIELD OFFICEMIKEGALLAGHEREAGLE COUNTY COMMISSIONERLIZAGRAHAMCDOWVISSGEHLANDOWNERSRUSSGEHBUJNESS OWNERLIZAGRAHAMCDWPATRICIAHANRENYAMPA VALLEY ELECTRICJOANHARNENYAMPA VALLEY ELECTRICJOANHARNENYAMPA VALLEY ELECTRICJOANHARNENYAMPA VALLEY RANCH			
SUZYBRUCELANDOWNERGERIBRUGGINKVINCECARNAHANVINCECARNAHANELLIECARYLECO-TRAILSMEAGHANCASTORGRAND RIVER CONSULTANTSMIKECHAMASLARRYCLAXTONARRYCLAXTONCHARDCLYNCKELARRYCOHAGENCINDYCOHAGENCHRISCOLLINSRANCH MANAGERSTEVECONLINSDAVIDSONUSDA - NRCS EAGLE COUNTYHANKDE GANAHLLANDOWNERDOUGDECOSTAWALTDORMANDOUGDECOSTAVALTDORMANHOLY CROSS ENERGYKIRKEBERLDANELLISONCLARKEWINGCLARKEWINGVENDYFISHERNOMFISHERNOMFRESQUESBUD/KIPGATESLIZAGRAHAMCDSGALAGHERBUD/KIPGATESLIZAGRAHAMCDWPATRICIAHANRONILZAGRAHAMCDWPATRICIAHANRISJOANHARRESOJOANHARRESOJOANHARRESOJOANHARRESOJOANHARRESOJOANHARRESOJOANHARRESOJOANHARRESOJOANHARRESOJOANHARRESOJOANHARRESOJOANHARRESO <t< td=""><td></td><td></td><td></td></t<>			
GERIBRUGGINKVINCECARNAHANELLIECARYLELLIECARYLECO-TRAILSMEAGHANCASTORGRAND RIVER CONSULTANTSMIKECHAMASLARRYCLAXTONKCEL ENERGYRICHARDCLYNCKELARDWNERCINDYCOHAGENEAGLE VALLEY LAND TRUSTCINDYCOLLINSRANCH MANAGERSTEVECONLINSIBBCODENNISDAVIDSONUSDA - NRCS EAGLE COUNTYHANKDE GANAHLLANDOWNERDOUGDECOSTAJOEDOERRUSFS - EAGLE RANGER DISTRICTWALTDORMANHOLY CROSS ENERGYKIRKEBERLCLARKEWINGLARKEULISONRICKFISHERRICKFISHERMUNDYFISHERMUNDYFISHERSTEAMBOAT BOARD OF REALTORSTOMFRESQUESBLM- GLENWOOD SPRINGS FIELD OFFICEMIKEGALLAGHEREAGLE COUNTY COMMISSIONERBUD/KIPGATESBUD/KIPGATESRUSSGEHLBUSINESS OWNERLIZAGRAHAMCDOWPATRICIAHAMMONGREGHANSENYAMPA VALLEY ELECTRICJOANHARNEDJOANHARNEDJOANHARNEDJOANHARNENJOANHARNENJOANHARNENJOANHARNEN </td <td></td> <td></td> <td></td>			
VINCECARNAHANELLIECARYLECO-TRAILSELGECARYLECO-TRAILSMEAGHANCASTORGRAND RIVER CONSULTANTSMIKECHAMASLARRYCLAXTONXCEL ENERGYRICHARDCLYNCKELANDOWNERCINDYCOHAGENEAGLE VALLEY LAND TRUSTCHRISCOLLINSRANCH MANAGERSTEVECONLINSIBBCODENNISDA VIDSONUSDA – NRCS EAGLE COUNTYHANKDE GANAHLLADOWNERDOUGDECOSTAJOEDOERRUSFS – EAGLE RANGER DISTRICTWALTDORMANHOLY CROSS ENERGYKIRKBERLDANELLISONROUTT COUNTY COMMISSIONERCLARKFISHERMOTORIZED RECREATIONWENDYFISHERSTEAMBOAT BOARD OF REALTORSTOMFRESQUESBLM - GLENWODD SPRINGS FIELD OFFICEMIKEGALLAGHEREAGLE COUNTY COMMISSIONERLIZAGRAHAMCDOWPATRICIAHAMMONLANDOWNERSRUSSGEHLBUSINGES OWNERLIZAGRAHAMCDOWPATRICIAHAMRONYAMPA VALLEY ELECTRICJOANHARNESYAMPA VALLEY ELECTRICJOANHARNESYAMPA VALLEY ELECTRICJOANHARNESYAMPA VALLEY RANCH			LANDOWNER
ELLIECARYLECO-TRAILSMEAGHANCASTORGRAND RIVER CONSULTANTSMIKECHAMASLARRYCLAXTONXCEL ENERGYRICHARDCLYNCKELANDOWNERCINDYCOHAGENEAGLE VALLEY LAND TRUSTCHRISCOLLINSRANCH MANAGERSTEVECONLINSIBBCODENNISDAVIDSONUSDA - NRCS EAGLE COUNTYHANKDE GANAHLLANDOWNERDOUGDECOSTAJOEDOERRUSFS - EAGLE RANGER DISTRICTWALTDORMANHOLY CROSS ENERGYKIRKEBERLCLARKEWINGLANDOWNERRICKFISHERMOTORIZED RECREATIONWENDYFISHERSTEAMBOAT BOARD OF REALTORSTOMFRESQUESBLM - GLENWOOD SPRINGS FIELD OFFICEMIKEGALLAGHEREAGLE COUNTY COMMISSIONERLIZAGRAHAMCDOWPATRICIAHAMMONLANDOWNERSRUSSGEHLBUSINESS OWNERLIZAGRAHAMCDOWPATRICIAHAMMONGREGHANSENYAMPA VALLEY ELECTRICJOANHARNEDVAILBOARD OF REALTORSJOELHARRISINTERESTED INDIVIDUALJOANHARRISONPINEY VALLEY RANCH			
MEAGHANCASTORGRAND RIVER CONSULTANTSMIKECHAMASLARRYCLAXTONXCEL ENERGYRICHARDCLYNCKELANDOWNERCINDYCOHAGENEAGLE VALLEY LAND TRUSTCHRISCOLLINSRANCH MANAGERSTEVECONLINSIBBCODENNISDAVIDSONUSDA – NRCS EAGLE COUNTYHANKDE GANAHLLANDOWNERDOUGDECOSTAJOEDOERRUSFS – EAGLE RANGER DISTRICTWALTDORMANHOLY CONST ENERGYKIRKEBERLCLARKEWINGLANDOWNERRICKFISHERSTEAMBOAT BOARD OF REALTORSTOMFRESQUESBLM - GLENWOOD SPRINGS FIELD OFFICEMIKEGALLAGHEREAGLE COUNTY COMMISSIONERLIZAGRAHAMCDOWPATRICIAHAMMONLANDOWNERSRUSSGEHLBUSINESS OWNERLIZAGRAHAMCDOWPATRICIAHAMNONJANANDANGREGHANSENYAMPA VALLEY ELECTRICJOANHARRISVAILBOARD OF REALTORSJOANHARRISYAMPA VALLEY ELECTRICJOANHARRISONPINEY VALLEY RANCH			
MIKECHAMASLARRYCLAXTONXCEL ENERGYRICHARDCLYNCKELANDOWNERCINDYCOHAGENEAGLE VALLEY LAND TRUSTCHRISCOLLINSRANCH MANAGERSTEVECONLINSIBBCODENNISDAVIDSONUSDA – NRCS EAGLE COUNTYHANKDE GANAHLLANDOWNERDOUGDECOSTAVALTDORMANHOLY CROSS ENERGYKIRKEBERLDANELLISONROUTT COUNTY COMMISSIONERCLARKEWINGLANDOWNERRICKFISHERMOTORIZED RECREATIONWENDYFISHERSTEAMBOAT BOARD OF REALTORSTOMFRESQUESBLM - GLENWOOD SPRINGS FIELD OFFICEMIKEGATLSLANDOWNERSBUD/KIPGRAHAMCDOWPATRICIAHAMMONLANDOWNERSIZAGRAHAMCDOWPATRICIAHAMMONJAMPA VALLEY ELECTRICJOANHARNEDVAILBOARD OF REALTORSJOANHARNENYAMPA VALLEY ELECTRICJOANHARNENYAMPA VALLEY ELECTRICJOANHARNENYAMPA VALLEY ELECTRICJOANHARNENYAMPA VALLEY ELECTRICJOANHARRISONPINEY VALLEY RANCH		-	
LARRYCLAXTONXCEL ENERGYRICHARDCLYNCKELANDOWNERCINDYCOHAGENEAGLE VALLEY LAND TRUSTCHRISCOLLINSRANCH MANAGERSTEVECONLINSSIBBCODENNISDAVIDSONUSDA - NRCS EAGLE COUNTYHANKDE GANAHLLANDOWNERDOUGDECOSTAJOEDOERRUSFS - EAGLE RANGER DISTRICTWALTDORMANHOLY CROSS ENERGYKIRKEBERLCLARKEWINGLANDOWNERRICKFISHERMOTORIZED RECREATIONWENDYFISHERSTEAMBOAT BOARD OF REALTORSTOMFRESQUESBLM - GLENWOOD SPRINGS FIELD OFFICEMIKEGALLAGHEREAGLE COUNTY COMMISSIONERBUDKIPGATESLANDOWNERSRUSSGEHLBUSINESS OWNERLIZAGRAHAMCDOWPATRICIAHANMONTAMPA VALLEY ELECTRICJOANHARNEDVALLBOARD OF REALTORSJOANHARNEDVALLEY AANCHDANHARNEDVALLEY AANCH			GRAND RIVER CONSULTANTS
RICHARDCLYNCKELANDOWNERCINDYCOHAGENEAGLE VALLEY LAND TRUSTCINDYCOLLINSRANCH MANAGERSTEVECONLINSIBBCODENNISDAVIDSONUSDA - NRCS EAGLE COUNTYHANKDE GANAHLLANDOWNERDOUGDECOSTAJOEJOEDOERRUSFS - EAGLE RANGER DISTRICTWALTDORMANHOLY CROSS ENERGYKIRKEBERLJOEDANNELLISONROUTT COUNTY COMMISSIONERCLARKEWINGLANDOWNERRICKFISHERMOTORIZED RECREATIONWENDYFISHERSTEAMBOAT BOARD OF REALTORSMIKEGALLAGHEREAGLE COUNTY COMMISSIONERBUD/KIPGATESLANDOWNERSRUSSGEHLBUSINESS OWNERLIZAGRAHAMCDOWPATRICIAHAMMONTAMPA VALLEY ELECTRICJOANHARNEDVAILBOARD OF REALTORSJOANHARNEDVAILBOARD OF REALTORSJOANHARNEDYAMPA VALLEY ELECTRICJOANHARNEDYAMPA VALLEY ELECTRICJOANHARNEDYAMPA VALLEY ELECTRICJOANHARNEDYAMPA VALLEY ELECTRICJOANHARNEDYAMPA VALLEY ELECTRICJOANHARNEDYAMPA VALLEY RANCH			
CINDYCOHAGENEAGLE VALLEY LAND TRUSTCHRISCOLLINSRANCH MANAGERSTEVECONLINSIBBCODENNISDA VIDSONUSDA – NRCS EAGLE COUNTYHANKDE GANAHLLANDOWNERDOUGDECOSTAJOEJOEDOERRUSFS – EAGLE RANGER DISTRICTWALTDORMANHOLY CROSS ENERGYKIRKEBERLJOEDANELLISONROUTT COUNTY COMMISSIONERCLARKEWINGLANDOWNERRICKFISHERMOTORIZED RECREATIONWENDYFISHERSTEAMBOAT BOARD OF REALTORSTOMFRESQUESBLM - GLENWOOD SPRINGS FIELD OFFICEMIKEGALLAGHEREAGLE COUNTY COMMISSIONERBUD/KIPGATESLANDOWNERSRUSSGEHLBUSINESS OWNERLIZAGRAHAMCDOWPATRICIAHAMSONYAMPA VALLEY ELECTRICJOANHARREDVAILBOARD OF REALTORSJOELHARRISONPINEY VALLEY RANCH			
CHRISCOLLINSRANCH MANAGERSTEVECONLINSIBBCODENNISDAVIDSONUSDA - NRCS EAGLE COUNTYHANKDE GANAHLLANDOWNERDOUGDECOSTAJOEJOEDOERRUSFS - EAGLE RANGER DISTRICTWALTDORMANHOLY CROSS ENERGYKIRKEBERLJOENRCLARKEWINGLANDOWNERRICKFISHERMOTORIZED RECREATIONWENDYFISHERSTEAMBOAT BOARD OF REALTORSTOMFRESQUESBLM - GLENWOOD SPRINGS FIELD OFFICEMIKEGALLAGHEREAGLE COUNTY COMMISSIONERLIZAGRAHAMCDOWPATRICIAHAMMONIIZAGRAHAMDOWPATRICIAHARNEDYAMPA VALLEY ELECTRICJOANHARRISONPINEY VALLEY RANCH			
STEVECONLINSIBBCODENNISDAVIDSONUSDA – NRCS EAGLE COUNTYHANKDE GANAHLLANDOWNERDOUGDECOSTAJOEDOERRUSFS – EAGLE RANGER DISTRICTWALTDORMANHOLY CROSS ENERGYKIRKEBERLDANELLISONROUTT COUNTY COMMISSIONERCLARKEWINGLANDOWNERRICKFISHERMOTORIZED RECREATIONWENDYFISHERSTEAMBOAT BOARD OF REALTORSTOMFRESQUESBLM - GLENWOOD SPRINGS FIELD OFFICEMIKEGALLAGHEREAGLE COUNTY COMMISSIONERLIZAGRAHAMCDOWPATRICIAHAMMONJAMPA VALLEY ELECTRICJOANHARNEDVAILBOARD OF REALTORSJOELHARRISINTERESTED INDIVIDUALJOANHARNEDVAILBOARD OF REALTORSJOELHARRISONPINEY VALLEY RANCH			
DENNISDAVIDSONUSDA - NRCS EAGLE COUNTYHANKDE GANAHLLANDOWNERDOUGDECOSTAJOEDOERRUSFS - EAGLE RANGER DISTRICTWALTDORMANHOLY CROSS ENERGYKIRKEBERLDANELLISONROUTT COUNTY COMMISSIONERCLARKEWINGLANDOWNERRICKFISHERMOTORIZED RECREATIONWENDYFISHERSTEAMBOAT BOARD OF REALTORSTOMFRESQUESBLM - GLENWOOD SPRINGS FIELD OFFICEMIKEGALLAGHEREAGLE COUNTY COMMISSIONERBUD/KIPGATESLANDOWNERSRUSSGEHLBUSINESS OWNERLIZAGRAHAMCDOWPATRICIAHAMONTGREGHANSENYAMPA VALLEY ELECTRICJOANHARRISINTERESTED INDIVIDUALDANHARRISONPINEY VALLEY RANCH			
HANKDE GANAHLLANDOWNERDOUGDECOSTAJOEDOERRUSFS - EAGLE RANGER DISTRICTWALTDORMANHOLY CROSS ENERGYKIRKEBERLDANELLISONROUTT COUNTY COMMISSIONERCLARKEWINGLANDOWNERRICKFISHERMOTORIZED RECREATIONWENDYFISHERSTEAMBOAT BOARD OF REALTORSTOMFRESQUESBLM - GLENWOOD SPRINGS FIELD OFFICEMIKEGALLAGHEREAGLE COUNTY COMMISSIONERBUD/KIPGATESLANDOWNERSRUSSGEHLBUSINESS OWNERLIZAGRAHAMCDOWPATRICIAHAMMONYAMPA VALLEY ELECTRICJOANHARNEDVAILBOARD OF REALTORSJOELHARRISINTERESTED INDIVIDUALJOANHARRISONPINEY VALLEY RANCH			
DOUGDECOSTAJOEDOERRUSFS - EAGLE RANGER DISTRICTWALTDORMANHOLY CROSS ENERGYKIRKEBERLDANELLISONROUTT COUNTY COMMISSIONERCLARKEWINGLANDOWNERRICKFISHERMOTORIZED RECREATIONWENDYFISHERSTEAMBOAT BOARD OF REALTORSTOMFRESQUESBLM - GLENWOOD SPRINGS FIELD OFFICEMIKEGALLAGHEREAGLE COUNTY COMMISSIONERBUD/KIPGATESLANDOWNERSRUSSGEHLBUSINESS OWNERLIZAGRAHAMCDOWPATRICIAHAMMONGREGHANSENYAMPA VALLEY ELECTRICJOANHARNEDVAILBOARD OF REALTORSJOELHARRISINTERESTED INDIVIDUALDANHARRISONPINEY VALLEY RANCH			
JOEDOERRUSFS - EAGLE RANGER DISTRICTWALTDORMANHOLY CROSS ENERGYKIRKEBERLDANELLISONROUTT COUNTY COMMISSIONERCLARKEWINGLANDOWNERRICKFISHERMOTORIZED RECREATIONWENDYFISHERSTEAMBOAT BOARD OF REALTORSTOMFRESQUESBLM - GLENWOOD SPRINGS FIELD OFFICEMIKEGALLAGHEREAGLE COUNTY COMMISSIONERBUD/KIPGATESLANDOWNERSRUSSGEHLBUSINESS OWNERLIZAGRAHAMCDOWPATRICIAHAMMONYAMPA VALLEY ELECTRICJOANHARNEDVAILBOARD OF REALTORSJOELHARRISINTERESTED INDIVIDUALDANHARRISONPINEY VALLEY RANCH			LANDOWNER
WALTDORMANHOLY CROSS ENERGYKIRKEBERLDANELLISONROUTT COUNTY COMMISSIONERCLARKEWINGLANDOWNERRICKFISHERMOTORIZED RECREATIONWENDYFISHERSTEAMBOAT BOARD OF REALTORSTOMFRESQUESBLM - GLENWOOD SPRINGS FIELD OFFICEMIKEGALLAGHEREAGLE COUNTY COMMISSIONERBUD/KIPGATESLANDOWNERSRUSSGEHLBUSINESS OWNERLIZAGRAHAMCDOWPATRICIAHAMMONJAMPA VALLEY ELECTRICJOANHARNEDVAILBOARD OF REALTORSJOELHARRISINTERESTED INDIVIDUALDANHARRISONPINEY VALLEY RANCH			
KIRKEBERLDANELLISONROUTT COUNTY COMMISSIONERCLARKEWINGLANDOWNERRICKFISHERMOTORIZED RECREATIONWENDYFISHERSTEAMBOAT BOARD OF REALTORSTOMFRESQUESBLM - GLENWOOD SPRINGS FIELD OFFICEMIKEGALLAGHEREAGLE COUNTY COMMISSIONERBUD/KIPGATESLANDOWNERSRUSSGEHLBUSINESS OWNERLIZAGRAHAMCDOWPATRICIAHAMMONJOANJOELHARNEDVAILBOARD OF REALTORSJOELHARRISONPINEY VALLEY RANCH			
DANELLISONROUTT COUNTY COMMISSIONERCLARKEWINGLANDOWNERRICKFISHERMOTORIZED RECREATIONWENDYFISHERSTEAMBOAT BOARD OF REALTORSTOMFRESQUESBLM - GLENWOOD SPRINGS FIELD OFFICEMIKEGALLAGHEREAGLE COUNTY COMMISSIONERBUD/KIPGATESLANDOWNERSRUSSGEHLBUSINESS OWNERLIZAGRAHAMCDOWPATRICIAHAMMONYAMPA VALLEY ELECTRICJOANHARNEDVAILBOARD OF REALTORSJOELHARRISINTERESTED INDIVIDUALDANHARRISONPINEY VALLEY RANCH			HOLY CROSS ENERGY
CLARKEWINGLANDOWNERRICKFISHERMOTORIZED RECREATIONWENDYFISHERSTEAMBOAT BOARD OF REALTORSTOMFRESQUESBLM - GLENWOOD SPRINGS FIELD OFFICEMIKEGALLAGHEREAGLE COUNTY COMMISSIONERBUD/KIPGATESLANDOWNERSRUSSGEHLBUSINESS OWNERLIZAGRAHAMCDOWPATRICIAHAMMONYAMPA VALLEY ELECTRICJOANHARREDVAILBOARD OF REALTORSJOELHARRISINTERESTED INDIVIDUALDANHARRISONPINEY VALLEY RANCH			
RICKFISHERMOTORIZED RECREATIONWENDYFISHERSTEAMBOAT BOARD OF REALTORSTOMFRESQUESBLM - GLENWOOD SPRINGS FIELD OFFICEMIKEGALLAGHEREAGLE COUNTY COMMISSIONERBUD/KIPGATESLANDOWNERSRUSSGEHLBUSINESS OWNERLIZAGRAHAMCDOWPATRICIAHAMMONJOEGJOELHARRISVAILBOARD OF REALTORSJOELHARRISONPINEY VALLEY RANCH		ELLISON	
WENDYFISHERSTEAMBOAT BOARD OF REALTORSTOMFRESQUESBLM - GLENWOOD SPRINGS FIELD OFFICEMIKEGALLAGHEREAGLE COUNTY COMMISSIONERBUD/KIPGATESLANDOWNERSRUSSGEHLBUSINESS OWNERLIZAGRAHAMCDOWPATRICIAHAMMONIGREGHANSENYAMPA VALLEY ELECTRICJOANHARNEDVAILBOARD OF REALTORSJOELHARRISINTERESTED INDIVIDUALDANHARRISONPINEY VALLEY RANCH			
TOMFRESQUESBLM - GLENWOOD SPRINGS FIELD OFFICEMIKEGALLAGHEREAGLE COUNTY COMMISSIONERBUD/KIPGATESLANDOWNERSRUSSGEHLBUSINESS OWNERLIZAGRAHAMCDOWPATRICIAHAMMONGREGHANSENYAMPA VALLEY ELECTRICJOANHARNEDVAILBOARD OF REALTORSJOELHARRISINTERESTED INDIVIDUALDANHARRISONPINEY VALLEY RANCH	RICK	FISHER	MOTORIZED RECREATION
MIKEGALLAGHEREAGLE COUNTY COMMISSIONERBUD/KIPGATESLANDOWNERSRUSSGEHLBUSINESS OWNERLIZAGRAHAMCDOWPATRICIAHAMMONGREGHANSENYAMPA VALLEY ELECTRICJOANHARNEDVAILBOARD OF REALTORSJOELHARRISINTERESTED INDIVIDUALDANHARRISONPINEY VALLEY RANCH	WENDY	FISHER	STEAMBOAT BOARD OF REALTORS
BUD/KIPGATESLANDOWNERSRUSSGEHLBUSINESS OWNERLIZAGRAHAMCDOWPATRICIAHAMMONGREGHANSENYAMPA VALLEY ELECTRICJOANHARNEDVAILBOARD OF REALTORSJOELHARRISINTERESTED INDIVIDUALDANHARRISONPINEY VALLEY RANCH	TOM	FRESQUES	BLM - GLENWOOD SPRINGS FIELD OFFICE
RUSSGEHLBUSINESS OWNERLIZAGRAHAMCDOWPATRICIAHAMMONGREGHANSENYAMPA VALLEY ELECTRICJOANHARNEDVAILBOARD OF REALTORSJOELHARRISINTERESTED INDIVIDUALDANHARRISONPINEY VALLEY RANCH	MIKE	GALLAGHER	EAGLE COUNTY COMMISSIONER
LIZAGRAHAMCDOWPATRICIAHAMMONGREGHANSENYAMPA VALLEY ELECTRICJOANHARNEDVAILBOARD OF REALTORSJOELHARRISINTERESTED INDIVIDUALDANHARRISONPINEY VALLEY RANCH		GATES	
PATRICIAHAMMONGREGHANSENYAMPA VALLEY ELECTRICJOANHARNEDVAILBOARD OF REALTORSJOELHARRISINTERESTED INDIVIDUALDANHARRISONPINEY VALLEY RANCH	RUSS	GEHL	BUSINESS OWNER
GREGHANSENYAMPA VALLEY ELECTRICJOANHARNEDVAILBOARD OF REALTORSJOELHARRISINTERESTED INDIVIDUALDANHARRISONPINEY VALLEY RANCH	LIZA	GRAHAM	CDOW
JOANHARNEDVAILBOARD OF REALTORSJOELHARRISINTERESTED INDIVIDUALDANHARRISONPINEY VALLEY RANCH	PATRICIA	HAMMON	
JOELHARRISINTERESTED INDIVIDUALDANHARRISONPINEY VALLEY RANCH	GREG	HANSEN	YAMPA VALLEY ELECTRIC
DAN HARRISON PINEY VALLEY RANCH	JOAN	HARNED	VAILBOARD OF REALTORS
	JOEL	HARRIS	INTERESTED INDIVIDUAL
MERRILL HASTINGS LANDOWNER	DAN	HARRISON	PINEY VALLEY RANCH
	MERRILL	HASTINGS	LANDOWNER

RANDY	HATFIELD
CARL	HEROLD
JIM	HICKS
STEVE	HILL
BRITTA & GARY	HORN
TERRY	IRELAND
LORI	JAZWICK
WILLIAM	JOHNSON
MIKE	JONES
GEORGE	JOUFLAS
DAVE	KIEPER
LEROY	KIRBY
BERNARD	KNOTT
CAP	KUNEY
MERV	LAPIN
REBECCA	LEONARD
PAT	LUARK
DAVID	LUCERO
NOWELL	MAY
DEENA	MCMULLEN
ARN	MENCONI
MATT	
KAY	MERLINO MEYRING
LIBBIE	MILLER
PAUL	MILLER
MELISSA	MILLER
JOHN	MILLIGAN
KEITH	MONTAG
C. J.	MUCKLOW
CATHY	NEELAN
MIKE & MERILEE	NEELIS
ED	NEILSON
WAYNE	NELSON
SUSAN	NOTTINGHAM
ANN	OLIVER
JIM	PEARCE
MARY JEAN	PERRY
CHUCK	PERRY
JEANIE	PETERSON
VERN	PHINNEY
WILLIAM	POST
CHUCK	POWERS
BILL AND VIRGINIA	REDMOND
JOHN AND SARA	REDMOND
DEAN	ROSSI
JOE	ROSSI
JIM	ROSSI
JERRY	SCHALNUS
RANDY	SCHLEGEL
JILL	SCHLEGEL
ROD	SCHLEGEL

LANDOWNER CDOW LANDOWNER U. S. FISH AND WILDLIFE SERVICE **USDA - NRCS ROUTT COUNTY** LANDOWNER COLORADO RURAL ELECTRIC ASSOCIATION LANDOWNER TIMBERLINE TRAILRIDERS EAGLE COUNTY PLANNING DEPT. LANDOWNER PINEY VALLEY RANCH BLACK MTN RANCH IPAMS EAGLE COUNTY COMMISSIONER OUTFITTER LANDOWNER CDOW MOTORIZED RECREATION USFS - YAMPA RANGER DISTRICT EAGLE COUNTY PLANNING DEPT. CSU COOPERATIVE EXTENSION, ROUTT CO. NORTH AMERICAN MEDIATION ASSOCIATES LANDOWNERS NRCS USFS - WHITE RIVER NF SO LANDOWNER THE NATURE CONSERVANCY COLO. R. WATER CONSERVATION DISTRICT INTERESTED INDIVIDUAL INTERESTED INDIVIDUAL USFS - HOLY CROSS RANGER DISTRICT PINEY VALLEY RANCH LANDOWNERS LANDOWNERS LANDOWNER LANDOWNER LANDOWNER LANDOWNER LANDOWNER LANDOWNER

LANDOWNER

TODD	SCHLEGEL	LANDOWNER
KEITH	SCOTT	LANDOWNER
JENNIFER	SEIDENBERG	COLORADO WILDERNESS NETWORK
KIRK	SHINER	LANDOWNER
WAYNE	SHOEMAKER	BAR A RANCH
BRUCE	SIGLER	CDOW
DENNIS	SLUNAKER	COLORADO BOWHUNTER'S ASSOCIATION
WILLIAM	STEPHENS	
KEN	STROM	AUDUBON COLORADO
NICK	STRUBI	LANDOWNER
KERRY	SUNDEEN	GRAND RIVER CONSULTANTS
JACK	TAYLOR	STATE SENATOR – DISTRICT 8
BOB	TIMBERMAN	USFWS – PARTNERS FOR WILDLIFE
JOHN	TOOLEN	CDOW
PAT	TUCKER	CDOW
KEVIN	URIE	DENVER WATER
SUSAN	WERNER	CDOW
CRAIG	WESCOATT	CDOW
LINDA	WESCOATT	VAIL BOARD OF REALTORS
DENNIS	WINN	PINEY VALLEY RANCH
PETE	WITHER	ROUTT COUNTY RIDERS - CYCLYST
BEN	WURTSMITH	LANDOWNER
DAYNA	WURTSMITH	LANDOWNER
CHRIS	WYPYCH	YAMPA VALLEY ELECTRIC
	STEAMBOAT PILOT	MEDIA
	SAWMILL RANCH LLC	
	ROARING FORK AUDUBON SOCIETY	
	ROUTT COUNTY PLANNING DEPARTME	ENT
	COMMUNITY AGRICULTURE ALLIANCE	E
	UPPER YAMPA WATER CONSERVANCY	DISTRICT
	WEST EAGLE RANCH LLC	
	DOUBLE J LAND & CATTLE CO	
	TIMBERLINE TRAILRIDERS	

Appendix B: Possible funding sources for Greater Sage-Grouse habitat improvement projects

Available Funding Opportunities for Greater Sage-Grouse Habitat Conservation in Eagle County and Routt County								
Agency/ Organization	Grant / Program	What land is eligible?	Length of agreement	Rental Payments	Easements	Cost share	Applicant obligations	Contact Information
Division (CDOW)	Habitat Partnership Program	All land is eligible w here w ildlife/human interactions occur - empahsis is on big game conflicts and habitat management.	Variable			Variable	Contact local District Wildlife Manager and develop proposal. Must be able to evaluate the success of project based on objectives.	Local District Wildlife Manager http://wildlife.state.co.us/
Colorado Division of Wildlife (CDOW)	Cooperative Habitat Improvement Program (CHIP)	All private land for w hich the habitat improvement has been approved by the area habitat biologist	10 years			85%	Applicant must provide 15% of cost of habitat improvement and must ensure practice is maintained through the term of the contract.	Mike Grode (970)255-6185 http://wildlife.state.co.us/
	Conservation Reserve Program (CRP)	Highly erodible cropland that has been planted for 4 of the 6 years preceding enactment of the 2002 law . Marginal pastureland is also eligible.	10-15 years	Payment based on length of agreement		50%	Develop and follow a plan for the conversion of cropland to a less intensive use. Also, assist with the cost, establishment, and maintenance of conservation practices.	Routt County and Eagle County NRCS offices w w w .nrcs.usda.gov
RCS)	Conservation Reserve Program Continuous Sign-up	Highly erodible cropland that has been planted for 4 of the 6 years preceding enactment of the 2002 law . Marginal pastureland is also eligible.	10-15 years	Payment based on length of agreement		50% to 90%	Develop and follow a plan to implement riparian buffers, wildlife habitat buffers, w etland buffers, filter strips, grass w aterw ays, shelterbelts, living snow fences, contour grass strips, salt tolerant vegetation, or shallow w ater areas for wildlife. Also, assist with the cost, establishment, and maintenance of conservation practices.	Routt County and Eagle County NRCS offices w w w .nrcs.usda.gov
in Service (N	Environmental Quality Incentives Program (EQIP)	All private land in agricultural production is eligible ; includes cropland, grassland, pastureland and non-industrial private forestland.	1-10 years	Payment based on length of agreement		up to 75%	Develop and follow an EQIP plan that describes the conservation and environmental purposes to be achieved; assist with installation costs.	Routt County and Eagle County NRCS offices w w w .nrcs.usda.gov
Conservatio	Farm and Ranchland Protection Program (FRPP)	Private land that contains prime farmland or other unique resources and is subject to a pending easement from an eligible entity.	Perpetual		one-time, up- front payment		Continue to use the land for agricultural purposes. Develop a conservation plan and comply with the terms of the easement.	Routt County and Eagle County NRCS offices w w w .nrcs.usda.gov
Natural Resources Conservation Service (NRCS)	Grassland Reserve Program (GRP)	Private land that includes grassland, forbs, or shrubs (including rangeland and pastureland); and land that historically was dominated by grasses, forbs, and shrubs and has significant value for plants and animals.	30 year or perpetual easement, or 10-30 year agreement	annual payment based on length of agreement	one-time, up- front payment on perpetual	up to 100%	Develop and follow a plan for the restoration and maintenance of grasslands. If necessary, assist with the cost of restoration. Can maintain agricultural use with development of a conservation plan.	Routt County and Eagle County NRCS offices w w w .nrcs.usda.gov
Na	Wetlands Reserve Program (WRP)	Most private w etlands converted to agricultural use prior to 1985 are eligible. Wetland must be restorable and suitable for w ildlife benefits.	30 year or perpetual easements, or restoration agreements		one-time, up- front payment	up to 100%	Develop and follow a plan for the restoration and maintenance of the w etland. If necessary, assist w ith the cost of restoration. Also, must give up agriculture production rights.	Routt County and Eagle County NRCS offices w w w .nrcs.usda.gov
	Wildlife Habitat Incentives Program (WHIP)	All private land is eligible, unless it is currently enrolled in CRP, WRP, or a similar program	5-15 years			up to 75%	Prepare and follow a wildlife habitat development plan; assist with installation costs.	Routt County and Eagle County NRCS offices w w w .nrcs.usda.gov
U.S. Fish and Wildlife Service (USF&WS)	Landowner Incentive Program (LIP)	All private and tribal land	Variable	Yes	Short and long term	up to 75%	Personnel from state agency will need to submit application, USF&WS will approve, and CDOW will administer grant in cooperation with the landow ner.	Ken Morgan (303)291-7404 http://wildlife.state.co.us/
U.S. Wildlin (U.	North American Wetland Conservation Act	State, private, Tribal, Federal?	Variable	No	Long-term	50%	Work with local USF&WS office, but grant is administered through USFWS Migratory Bird Office	Local Fish and Wildlife Service office or http://w w w .iw jv.org/

Agency/ Organization	Grant / Program	What land is eligible?	Length of agreement	Rental Payments	Easements	Cost share	Applicant obligations	Contact Information
U.S. Fish and Wildlife Service (continued)	North American Wetland Conservation Act, Small Grants	State, private, Tribal, Federal	Variable	No	Long-term	50%	Work with local USF&WS office, but grant is administered through USFWS Migratory Bird Office (Up to \$50K/grant)	Local Fish and Wildlife Service office or http://w w w .iw jv.org/
	Partners for Fish and Wildlife	All private land, w etland and riparian habitat has been a primary focus along w ith some treatment of sagebrush.	Variable, most projects delivered in 1-3 months			75-100%	Work w ith FWS Biologist to develop project plan. Follow management actions for duration of w ildlife extension agreement.	Bob Timberman (970)-723-4926 w w w .coloradopartners.fw s.gov
	Private Stewardship Grants Program	Private land	Variable	Yes	No	Variable	The contract and plan must provide quantifiable measures to evaluate the success of the project. The grant is administered through USFWS Ecological Services.	Local Fish and Wildlife Service office http://grants.fw s.gov/ (applications due 12/03 or 1/04)
	Section 6 Conservation Grants	State, private, Tribal, Federal	Variable			up to 75%	Work with local USF&WS office, but grant is administered through USFWS Ecological Services	Local Fish and Wildlife Service office http://grants.fw s.gov/
	State Wildlife Grants	State, private, Tribal, Federal	Variable	Yes	Short term and long term	75% planning, 50% implementa- tion	States, but not Tribes, must develop comprehensive wildlife management plans	Jim.Guthrie@co.state.us or Local Fish and Wildlife Service office http://grants.fws.gov/
	Tribal Wildlife Grants	Tribal	Variable			100%	Up to \$250,000 / tribe	Local Fish and Wildlife Service office http://grants.fws.gov/
U.S. Department of Agriculture	Western Region Sustainable Agriculture Research and Education (SARE)	Private land. Any farmer or rancher may apply.	Grant is funded for up to tw o years				Contact CSU Extention to develop grant proposals. Projects include research, demonstration, or educational projects related to sustainable agriculture. One of the goals of SARE is to enhance environmental quality and the natural resource base upon w hich the agricultural economy depends.	w sare@mendel.usu.edu http://w sare.usu.edu
Non-Governmental Organization Funds								
Great Outdoors Colorado (GOCO)	Legacy Initiative/ Open Space/ Wildlife Grants	All private and public land where state agencies, non-profict conservation organizations, local governments, or private land ow ners are interested in conservation and land protection.	Variable		Possible	Variable, usually requires a minimum 25% match	Personnel from local governments, non-profit land conservation organizations, CO Div. of Wildlife, and CO State Parks need to be submit proposal and manage contract.	w w w .goco.org (303)863-7522 info@goco.org
Mule Deer Foundation		All land that is critical to wildlife	Variable		Possible	Variable	Must go through FS, BLM or one of their corporate partners	w w w .muledeer.org 1-888-375-3337
Quail Unlimited		All land that potentially provides habitat for quail and (sometimes) sage grouse	Variable		Possible	Variable	Must go through FS, BLM or one of their corporate partners	www.qu.org
Rocky Mountain Elk Foundation		All land that is critical to w ildlife	Variable		Possible	Variable	Must go through FS, BLM or one of their corporate partners	www.rmef.org
National Fish and Wildlife Foundation		Special grants for research on all land that potentially provides habitat for fish and wildlife.	Variable		Possible	Minimum 1:1	Non-federal partners, community-based organizations, tribes, educational institutions, and other non-profit organizations.	www.nfwf.org
National Forest Foundation		On or adjacent to National Forests or Grasslands	Variable			1:1 ratio w ith private	Non-federal partners, community-based organizations, tribes, educational institutions, and other non-profit organizations.	www.natlforests.org

<u>Appendix C: Listing factors considered by the U.S. Fish and Wildlife Service in evaluating</u> possible action under the Endangered Species Act.

- Factor 1. Present or threatened destruction, modification, or curtailment of its habitat or range.
- Factor 2. Overutilization for commercial, recreational, scientific, or educational purposes.
- Factor 3. Disease or predation.
- Factor 4. Authorities and existing regulatory mechanisms.
- Factor 5. Other natural or manmade factors affecting its continued existence.

Appendix D: Summary of Schneider and Braun 1991 Report

In 1991, the CDOW initiated a study of sage-grouse in northern Eagle County and southern Routt County. The objectives of the study were to:

- check all traditional lek areas for activity
- search all suitable habitat for new leks
- radio-mark a sample of sage-grouse
- map sagebrush distribution in Eagle County
- locate all radio-marked birds at least once/week
- describe vegetative characteristics at observation sites
- test power line avoidance hypothesis
- locate unmarked sage-grouse.

The study was conducted in 1991. Information gained from the study includes:

- Four active leks were found in Eagle County, out of 22 traditional leks (this includes areas south of the Eagle River. The four active leks were north of the Eagle River). No new or previously unknown leks were discovered.
- Nine sage-grouse (seven males) were radio-marked, 2 at Willow, 3 at Watson (Routt County), and 4 at Sunnyside. Two of the Sunnyside birds, both males, moved to the Watson Creek area during the course of the study (March-August). The other seven birds stayed relatively close to the leks where they were captured.
- By the end of the study, 5 of the radio-marked birds suffered mortality from predation. A coyote killed one, two were killed by raptors, and two were taken in a manner consistent with raptors.
- Sagebrush distribution mapping showed nine relatively small areas of sagebrush steppe within the area bordered by the Eagle River, Colorado River, and Colorado Hwy. 131, and the Sunnyside area north of Burns. These areas ranged in size from 1433 to 13,121 acres but were intermixed with pinyon-juniper. The study report states that the intermix area "could theoretically be altered to expand the size of pure sagebrush stands."
- Eight of the nine radio-marked birds were always in areas greater than 1500 meters (4921 ft.) from pinyon-juniper stands. The other bird spent 54% of its time less than 400 m (1312 ft.) from pinyon-juniper.
- Vegetative cover characteristics of locations of 4 intensively followed males were: 12.3%

sagebrush, 29.2% grasses, 22.2% forbs, 29.1% bare ground, 5.1% dead sage, and 2% other shrubs. They were typically (74%) on north to east facing slopes averaging 10.4 degrees.

• Sage-grouse appeared to avoid power lines in the Sunnyside area.

The study presented the following recommendations:

- More intensive searching for strutting grounds should be done in spring. We believe small (2-4 strutting males) leks are being overlooked. Soliciting help from the public could possibly improve chances of finding these smaller leks.
- Vegetative characteristics of the Sunnyside, Willow Creek, and Watson Creek areas should be described to learn if differences occur among the areas which may influence sage-grouse use.
- Sage-grouse should be followed during winter to locate wintering areas in Eagle County.
- Lighter transmitters should be tried in an attempt to decrease the mortality rate of radiomarked birds.
- Hunting sage-grouse is still permitted in Eagle County. Until the CDOW can determine how to halt the apparent population decline, closure of sage-grouse hunting should be considered in Eagle County. [NOTE: sage-grouse hunting in this area was suspended in 1995.]
- The Eagle County sage-grouse population appears to be in serious trouble. Actions need to be taken NOW to keep sage-grouse in Eagle County from being extirpated.

(From Movements and Habitat Use By sage-grouse, Eagle County, Colorado March-August 1991. Schneider, J. W. and C. E. Braun, CDOW, Ft. Collins. 1991.)

Lek Name	1958	1959	1960	1961	1962	1963	1964	1965	1966	1967	1968	1969	1970	1971	1972	1973	1974	1975	1976	1977	1978	1979	1980
#301																							
Agnew																							
Alkali Creek																				2			
Alkali Creek #1																							
Alkali Creek #3																							
Alkali Creek West																							
Big Alkali Creek																						38	
Bowen Ranch	20	19	31	36	50	22	14	38	36	56		40	43	21	20					20		35	
Burns Rodeo #1	-	-																					
Burns Rodeo #2																							
Burns Rodeo #3	7	2	3																				
Castle Creek	· · ·																						
Catamount School																							
Greenhorn Gulch																	10			6	15	6	9
Hales Flat #1																				-	6	6	
Hales Flat #2	5	5	7		16	0	1	1				0									15	39	9
Los Amigos Ranch												-									1		
Milk Creek North #1											29		18		14	15	8		19	1		13	
Milk Creek North #2																							
Milk Creek South											0											9	
Newcomer					29	37	32	51	57	36	32	0	0										
Pump Gulch #1						0.		•				-									1		
Pump Gulch #2																							
Rukestrue Rd. #1																							
Rukestrue Rd. #2																							
State Bridge #1																							
State Bridge #2																							
State Bridge #3																							
New State Bridge																							
Sunnyside Creek #1	18	1	9			6		9			7	28									2	28	6
Sunnyside Creek #2									9												7		
Sunnyside Creek #3									-												40		
Sunnyside Creek #4																							
West Hill																							
West Hill #2																							1
Willow Creek #1																							
Willow Creek #2																							
Willow Creek #3																							
Willow Creek #4																							
Willow Creek - Upper																							
															-								
Total	50	27	50	36	95	65	47	99	102	92	68	68	61	21	34	15	18		19	29	87		

Appendix E: Northern Eagle County Male High Count Greater Sage-Grouse Lek Count Data

Lek Name	1981	1982	1983	1984	1985	5 1986	1987	1988	1989	1990	1991	1992	1993	1994	1995	1996	1997	1998	1999	2000	2001	2002	2003	2004
#301											0					0				0				
Agnew										0	0		0			0 0						0		
Alkali Creek										0 s	0					0 0				S		0		
Alkali Creek #1							3			0 s	0		0			0				0				
Alkali Creek #3																				s				
Alkali Creek West								0			0		0			0								
Big Alkali Creek								s		0	0						1			2		0	0	
Bowen Ranch	0	0	0	0	()	0	0	0	0	0 0		0	0	0	0 0		0	0	0				
Burns Rodeo #1								10 0		1 s			S				s			0 0		0	0	
Burns Rodeo #2							4	9	2	5 s			S				S			0 0		0	0	
Burns Rodeo #3							0	00		0 s	0		S				s			0		0		
Castle Creek										0	0									0		0		
Catamount School						s		s		-	0									0		0		
Greenhorn Gulch							1	70		0	0		0 0			0				-		0	0	
Hales Flat #1							1	00	_	0	0		0			0 0		0				0	0	
Hales Flat #2					(5	0	0	_		0		0			0		-	0	0 0		0	0	
Los Amigos Ranch								-						_		-		_					-	
Milk Creek North #1	s	11 s	;	10	(6		17	15	70	0		2	4	0	0 0	o		0	0 0		0		
Milk Creek North #2	-						0		-	0	5 4		4	00		0 0	0		0	0 0		0		
Milk Creek South				0	()	0	0		0 0	0		0			0 0	-					-		
Newcomer				s	8	3	4	7	2							0				0 0				
Pump Gulch #1				-						0	0													
Pump Gulch #2									_	-	0													
Rukestrue Rd. #1								2	3		0									0				
Rukestrue Rd. #2								30	-	0	0			_				_		0				
State Bridge #1							1			-	S		0	0		2		-	D	5 2		1		
State Bridge #2									_	_	S		0	-										
State Bridge #3									_	_	S		0			0								
New State Bridge									_	_			-			-							3	7
Sunnyside Creek #1							S			0	0				-	0 0	ъ			1			0	
Sunnyside Creek #2							0	0		3 s	s		4		S								0	
Sunnyside Creek #3							0	0		3 s	- 11		4		s					0			0	
Sunnyside Creek #4								-		3 s	s				1	1		0	0	0 0		0	0	
West Hill							1	ъ		0	- 0					3 0	б		0	-			0	
West Hill #2										0		s				0	1			0			-	
Willow Creek #1							7	9	25	17	15 s	1	7	1	7	5		5 1	5 1	3 7		6	11	7
Willow Creek #2										21 s			5	1				-						
Willow Creek #3						· ·					0		0		-					0				
Willow Creek #4										_	32		0		1	3 5		-	-	2				
Willow Creek - Upper													-							-				
Contraction of the second opport										_								_						
Total							58	79	72	60	20 51	4	6	4 2	7 1	6 13	1	5 1	5 1	8 14		7	14	14

Appendix E: Northern Eagle County Male High Count Greater Sage-Grouse Lek Count Data Continued:

s=sage-grouse sign

Appendix F: Southern Routt Count	y Molo High	Count Croater Sa	ngo Crouse I ok Count Data
Appendix F. Southern Koutt Count	y whate high	Count Greater Sa	ige-Grouse Lek Count Data

0 0

Toponas #2 Toponas #3

Toponas #4

Total

Watson Creek

0

ъ

Egeria Creek #1 Egeria Creek #2		1959	1960	1961	1962	1963	1964	1965	1966	1967	1968	1969	1970	1971	1972	1973	1974	1975	1976	1977	1978	1979	198
	20	20	9	11	3	96	68	28	23		15	21	28	23	20	20	16						
Finger Rock #1																							
Finger Rock Creek	26	18	2	2	8	3	22	6	4		45	22	28	2	2	10	0						
Five Pines	12	2			0	14	8	15	8		8	9	0	0	0	0							
Five Pines Mesa #1									23						5	0							
Five Pines Mesa #2															8	0							
Grumprecht's Dam											45	22			1	39	15						
Grumprecht's Meadow																							
King Creek																							
Klumpkers Pond(Kelly)																							
Stillwater																							
Toponas #1			10	25	7	39	22	17			0	6	2		24	25	10						
Toponas #2	19	13	13	43	30	14	0	10	12		19	40	44	31	14	35							
Toponas #3	3				34	39	-				0	0	0	0	0	0							
Toponas #4	-										-	-			-								
Watson Creek	17	17	11	10	35	37	54	27	44		59	49	70	36	49	3	13						
Halson Orcek												10		00									
Total	97	70	45	91	117	242	174	103	114		191	169	172	92	123	132	54						
																	· ·						
Total	97	70 [*]	45 ^r	91 ^r 1984	117 1985 1986	242 *	1988	103 *	114 1990	1991	191 1992	1993	172 *	92	123 *	132 [•]	54 1998	1999	2000	2001			20
Lek Name Egeria Creek #1							1988 0 D			1991		1993 0 D					· · ·	(0 0	2001	0		
Lek Name Egeria Creek #1 Egeria Creek #2							1988			1991		1993					· · ·	(0 0 0 0		0	0	
Lek Name Egeria Creek #1 Egeria Creek #2 Finger Rock #1							1988 0 0 0			ř 1991		*1993 0 *0 0					· · ·	(0 0 0 0 2 0	11	0 0 16	0	
Lek Name Egeria Creek #1 Egeria Creek #2 Finger Rock #1 Finger Rock Creek							1988 0 0 0 0			⁷ 1991		1993 0 0 0 0					· · ·	((11)	0 0 0 0 2 0 0 16	11	0 0 16 0	0 13 0	
Lek Name Egeria Creek #1 Egeria Creek #2 Finger Rock #1 Finger Rock Creek Five Pines							1988 0 0 0 0 0 0 0			⁷ 1991	1992	*1993 0 *0 0					· · ·		D 0 D 0 2 0 D 16 D 0	11	0 0 16 0 5	0	
Lek Name Egeria Creek #1 Egeria Creek #2 Finger Rock #1 Finger Rock Creek Five Pines Mesa #1							1988 0 0 0 0 0 0 0 0 0 0			71991		1993 0 0 0 0 0					· · ·		0 0 0 0 2 0 0 16 0 0 0 0 0 0	11	0 0 16 0 5 0	0 13 0 0	
Lek Name Egeria Creek #1 Egeria Creek #2 Finger Rock #1 Finger Rock Creek Five Pines Mesa #1 Five Pines Mesa #2							1988 0 0 0 0 0 0 0 0 0 0 0 0 0 0 0 0 0		ຳ 990 ້ ໂດ ້າວ ້າວ	1991	1992	1993 0 0 0 0 0 0 0 0 0 0 0	[*] 1994				· · ·		0 0 2 0 0 16 0 0 0 0 0 0 0 0	11	0 0 16 0 5 0 0	0 13 0 0 0 0	
Lek Name Egeria Creek #1 Egeria Creek #2 Finger Rock #1 Finger Rock Creek Five Pines Mesa #1 Five Pines Mesa #2 Grumprecht's Dam							1988 0 0 0 0 0 0 0 0 0 0 0 0 0 0 0 3			1991	1992	1993 0 0 0 0 0 0 0 0 0 0 0					· · ·		0 0 2 0 0 16 0 0 0 0 0 0 0 0 0 0 0 0	11	0 0 16 0 5 0 0 0 0	0 13 0 0 0 0 0 0	
Lek Name Egeria Creek #1 Egeria Creek #2 Finger Rock #1 Finger Rock Creek Five Pines Mesa #1 Five Pines Mesa #2 Grumprecht's Meadow							1988 0 0 0 0 0 0 0 0 0 0 0 0 0 0 0 0 0		ຳ 990 ້ ໂດ ້າວ ້າວ	1991	1992	1993 0 0 0 0 0 0 0 0 0 0 0	[*] 1994				1998		0 0 2 0 2 0 0 16 0 0 0 0 0 0 0 0 0 0 0 0 0 0 0 0	11	0 0 16 0 5 0 0 0 0 0 0	0 13 0 0 0 0 0 0 0 0 0	
Lek Name Egeria Creek #1 Egeria Creek #2 Finger Rock #1 Finger Rock Creek Five Pines Mesa #1 Five Pines Mesa #1 Five Pines Mesa #2 Grumprecht's Dam Grumprecht's Meadow King Creek							1988 0 0 0 0 0 0 0 0 0 0 0 0 0 0 0 0 0 0 0		ຳ 990 ້ ໂດ ້າວ ້າວ	71991	1992	1993 0 0 0 0 0 0 0 0 0 0 0	[*] 1994				1998		0 0 0 0 2 0 0 16 0 0 0 0 0 0 0 0 0 0 0 0 0 0 0 0 0 0 0 0	11	0 0 16 0 5 0 0 0 0 0 0 0 0	0 13 0 0 0 0 0 0 0 0 0 0	
Lek Name Egeria Creek #1 Egeria Creek #2 Finger Rock #1 Finger Rock Creek Five Pines Mesa #1 Five Pines Mesa #2 Grumprecht's Dam Grumprecht's Meadow King Creek Kumpkers Pond(Kelly)							1988 0 0 0 0 0 0 0 0 0 0 0 0 0 0 0 3		ຳ 990 ້ ໂດ ້າວ ້າວ	1991	1992	1993 0 0 0 0 0 0 0 0 0 0 0	[*] 1994				1998		0 0 0 0 2 0 0 16 0 0 0 0 0 0 0 0 0 0 0 0 0 0 0 0 0 0 0 0 0 0 0 0	0	0 0 16 0 5 0 0 0 0 0 0 0 0 0 0	0 13 0 0 0 0 0 0 0 0 0 0 0 0	
Lek Name Egeria Creek #1 Egeria Creek #2 Finger Rock #1 Finger Rock Creek Five Pines Mesa #1 Five Pines Mesa #1 Five Pines Mesa #2 Grumprecht's Dam Grumprecht's Meadow King Creek							1988 0 0 0 0 0 0 0 0 0 0 0 0 0 0 0 0 0 0 0		ຳ 990 ້ ໂດ ້າວ ້າວ	1991	1992	1993 0 0 0 0 0 0 0 0 0 0 0	[*] 1994				1998		0 0 0 0 2 0 0 16 0 0 0 0 0 0 0 0 0 0 0 0 0 0 0 0 0 0 0 0 0 0 0 0	11	0 0 16 0 5 0 0 0 0 0 0 0 0 0 0	0 13 0 0 0 0 0 0 0 0 0 0 25	

Appendix G: Explanation of Population Index Calculations

The population index used in the Northern Eagle/Southern Routt (NE/SR) Greater Sage Grouse Conservation Plan is calculated by the formula below:

Index = $(\# males/0.53 \ X \ 2.2) + \# males$

Where:

#males is the total of the high counts from each lek during the spring mating season;

0.53 is a correction factor to correct for the percent of males seen (53%), from Walsh et al. 2004;

2.2 is the assumed female:male ratio (2.2 females to 1 male), from Walsh et al., 2004.

The **number of females** is derived by dividing the number of males by 0.53, and multiplying by 2.2. The **number of males** is then added to the number of females to get the total.

Walsh et al. (2004) found that they were only finding 53% of the males from lek high counts in Middle Park, Colorado. They also conclude that there were 2.2 females per male in Middle Park. They number could vary between populations, but since Middle Park is close to NE/SR, these numbers seem reasonable to use here.

Using the above calculation formula, one can generate an index for the Northern Eagle/Southern Routt area using the 2004 male high count of 95:

Index = $(95/0.53 \times 2.2) + 95 = 489$ grouse.

One could also be conservative and make the assumption we are seeing all the males and use a correction factor of 1.0 instead of 0.53. This calculation yields an index of 304 grouse (95x2.2+95).

Therefore we can be relatively certain that there are at least 304 birds in the NE/SR area, and possibly as many as 489 in 2004.

It is interesting to apply the calculations to high counts from the past. Using high male counts from the 1960's (242 in Yampa/Toponas, 1963; and 102 in Burns/Wolcott, 1966), a conservative estimate can be derived:

344 X 2.2 + 344 = 1101 grouse

Using Walsh et al., a higher estimate can be derived: $344/0.53 \times 2.2 = 1772$ grouse.

In the 1960's, there were probably between 1100 and 1800 grouse, compared to 300-500 in 2004.

Walsh, D. P., G. C. White, T. E. Remington, and D. C. Bowden. 2004. Evaluation of the lek count index for greater sage-grouse. Wildlife Society Bulletin 32(1):56-68.

XIII. SIGNATURES

Name Œ TOD baner all to 01 Mi inst 82

Affiliation nsin 250 400 JUDY LAND OWNER N. EAGLE COUNTY & BOARD MEMBER HORSE MAT. METROASTE FIC ers 1755 And Dwyer L and Yampa n BIN Q, Compo ORENOS evs Clob 111 ail B. appre K 0 USES D. RO USES Ady cre DWM- COON Energy mas Dener Burns GTIZON FTPSUM.

Name Ben Nursangerth Warner Sutur Justan M. Weiner Justan M. Weiner May Altwing Dem Pacter	Affiliation Ranch Burns Colo. Bar A Panch CDOW CNOW POWATE CDOW	

Name mortos

Affiliation user an ser and ser land user 11 iner land 458 and lines and user indowner 1 11

Name Andreg Schattne mar DeCosta

Affiliation LAnd WORER 11 M 11 11 11 Public Cand 00 ND VGIA Lad use and MATHED Der Ranher

Diane	Bakk	en			
				1.111	
<u></u>					
1.0				_	
1	-				
	1				
	and the		1990 -		

Affiliation Wolcott Post Office / INDIV

Signatories to this plan have participated and concur with the plan development. They support the mission of the Plan to conserve and enhance the Greater Sage-Grouse population and habitats in Routt and Eagle Counties in ways that are compatible with existing and future land uses, thereby insuring the opportunity for people to enjoy this wildlife resource in perpetuity. Any actions undertaken by the signatories are strictly voluntary. Signing this plan shall in no way be construed to reduce or deprive the signatories of any rights or privileges they enjoy. Any party to this agreement can terminate with a written notice to the Workgroup via the Colorado Division of Wildlife Office in Steamboat Springs, CO. If the species is listed it is the signatories' option to withdraw from this agreement at anytime.

Name Sean Rosar arey : Brita HORN

Affiliation (Marado Rural Electric Der, Jand aworer LANDOWNERS ERANCHERS

m. Shefer enner Kon Jame Exec.V.P. General Manager

Affiliation i-States enerali sociation

Name WENPY Fisher	Affiliation 2004 Proside Strambart Springs

Private Sector Signature Page

The Nature Conservancy's Colorado Program (hereafter referred to as the Conservancy) was a participant in the development of this plan and concurs that the process used in the plan's development was inclusive and comprehensive. We support the purpose of the Plan, to conserve and enhance the Greater Sage-Grouse population and habitats in Routt and Eagle counties in ways that are compatible with existing land uses, thereby insuring the opportunity for people to enjoy this wildlife resource in perpetuity. By way of this signature the Conservancy agrees to consider the recommendations of this Plan in the implementation of strategies used to accomplish the Conservancy's mission, to preserve the plants, animals and natural communities that represent the diversity of life on Earth by protecting the lands and waters they need to survive. Any actions undertaken by the Conservancy in support of this plan are strictly voluntary. Signing this plan shall in no way be construed to reduce or deprive the Conservancy of any rights or privileges it enjoys. The Conservancy reserves the right terminate its inclusion as signatories to this plan at any time with a written notice to the Work Group via the Colorado Division of Wildlife Office in Steamboat Springs, CO.

1/04 Name, Title, Date ANN S. OLIVER YAMPA RIVER PROJET DIRECTOR



Cooperative Extension Colorado State University Office of the Director 1 Administration Building Fort Collins, Colorado 80523-4040 (970) 491-6281 FAX: (970) 491-6208

COLORADO STATE UNIVERSITY COOPERATIVE EXTENSION (CSUCE) SIGNATURE PAGE

Colorado State University Cooperative Extension has participated in the development of the Greater Sage-grouse Conservation Plan and concurs with the findings and direction. This organization supports the mission of the Plan to conserve and enhance Greater Sagegrouse population and habitats in Routt and Eagle counties in ways that are compatible with existing and future land uses, thereby, insuring the opportunity for people to enjoy this wildlife resource and private land stewardship in perpetuity. Any actions undertaken by CSUCE is strictly voluntary, however Cooperative Extension is dedicated to following the plan items as part of our educational mission to the citizens of Colorado. Signing this plan shows CSUCE's support, but does not forever commit the Cooperative Extension to any particular action.

Milan Rewerts Director Cooperative Extension Colorado State University

9-22-04 Date

Colorado State University, U.S. Department of Agriculture and Colorado eounties cooperating. Cooperative Extension programs are available to all without discrimination. OFFICE OF THE BOARD OF COMMISSIONERS (970) 328-8605 FAX: (970) 328-8629 TDD (970) 328-8797 Email: eagleadmin@eaglecounty.us www.eaglecounty.us



TOM C. STONE MICHAEL L. GALLAGHER ARN M. MENCONI

July 29, 2004

Chris Nolin, Chief Division of Conservation and Classification U.S. Fish and Wildlife Service 4401 North Fairfax Drive, Room 420 Arlington, VA 22203

RE: Greater Sage-Grouse Conservation Plan

Dear Chief Nolin:

Eagle County is supporting the Greater Sage-Grouse Conservation Plan developed by a working group made up of Eagle County and Routt County residents, special interests and the Division of Wildlife. This has been a thorough process and has resulted in a very focused plan.

We respectfully ask that the U.S. Fish and Wildlife Service give the local conservation plans an opportunity to work as opposed to taking action on the listing of the Greater Sage-Grouse. The locals have worked hard on the plans that show every sign of being exactly what is needed to protect the species.

Sincerely, EAGLE COUNTY BOARD OF COMMISSIONERS

Tom C. Stone, Chairn

TOIL C. Stone, Onain

Cc:

Susan Linner Field Supervisor U. S. Fish and Wildlife Service P.O. Box 25486, DFC Lakewood, Colorado 80225-0046

Al Pfister

Assistant Field Supervisor U. S. Fish and Wildlife Service 764 Horizon Drive, South Annex A Grand Junction, Colorado 81506-3904

TCS/rl

Field Supervisor Wyoming Ecological Services Office U. S. Fish and Wildlife Service 4000 Airport Parkway Cheyenne, Wyoming 82001

John Toolen

Wildlife Biologist Department of Natural Resources Division of Wildlife 711 Independent Avenue Grand Junction, CO 81505-7126

Eagle County Building, 500 Broadway, P.O. Box 850, Eagle, Colorado 81631-0850

Commissioner Memoria moved adoption of the following:

BOARD OF COUNTY COMMISSIONERS COUNTY OF EAGLE, STATE OF COLORADO

Resolution No. 2004 094

RESOLUTION IN SUPPORT OF THE GREATER SAGE-GROUSE CONSERVATION PLAN

WHEREAS, Eagle County, Colorado ("County") is a political subdivision of the State of Colorado, duly organized and existing pursuant to the laws and the Constitution of the State; and

WHEREAS, the County has participated in the development of the Greater Sage-Grouse Conservation Plan and the County concurs with the findings and direction of said plan; and

WHEREAS, the County desires to show its support for the Greater Sage-Grouse Conservation Plan by way of this Resolution; and

NOW, THEREFORE, BE IT RESOLVED BY THE BOARD OF COUNTY COMMISSIONERS OF THE COUNTY OF EAGLE, STATE OF COLORADO:

THAT, the Board of County Commissioners ("Board") hereby acknowledges that Eagle County has participated in the development of the Greater Sage-Grouse Conservation Plan and concurs with the findings and direction of said plan.

THAT, the Board supports the mission of the Greater Sage-Grouse Conservation Plan to conserve and enhance Greater Sage-Grouse population and habitats in Routt and Eagle Counties in ways that are compatible with existing and future land uses, thereby insuring the opportunity for people to enjoy this wildlife resource in perpetuity.

THAT, any actions taken by the County are strictly voluntary and signing this Resolution demonstrates the County's support, but shall in no way bind the County to any particular action.

THAT, the Board finds, determines and declares that this Resolution is necessary for the public health, safety and welfare of the citizens of the County of Eagle, State of Colorado.

MOVED, READ AND ADOPTED, by the Board of County Commissioners of the County of Eagle, State of Colorado, at its regular meeting, held this <u>2/</u> day of August, 2004.

COUNTY OF EAGLE, STATE OF COLORADO, by and through its BOARD OF COUNTY COMMISSIONERS

ATTEST:

Teak J. Simonton, Clerk to the

AGE

Board of County Commissioners

By: Tom C. Stone, Chairmap By: Michael L. Gallagher Commissioner By

Arn M. Menconi, Commissioner

Commissioner <u>Alloyby</u> seconded adoption of the foregoing resolution. The roll having been called, the vote was as follows:

Commissioner Tom C. Stone Commissioner Michael L. Gallagher Commissioner Arn M. Menconi

3/3

vote of the Board of County Commissioners

EAGLE COUNTY SIGNATURE PAGE

Eagle County has participated in the development of the Greater Sage Grouse Conservation Plan and concurs with the findings and direction. The Eagle County Board of County Commissioners support the mission of the Plan to conserve and enhance Greater Sage-grouse population and habitats in Routt and Eagle Counties in ways that are compatible with existing and future land uses thereby insuring the opportunity for people to enjoy this wildlife resource in perpetuity. Any actions undertaken by the county are strictly voluntary. Signing this plan shows the county's support, but shall in no way bind the county to any particular action.

ATTEST: Teak J. Simonton

Clerk to the Board of **County Commissioners** COUNTY OF EAGLE, STATE OF COLORADO, By and Through Its BOARD OF COUNTY COMMISSIONERS

TomC Stone Chairma

Michael L. Gallagher Commissioner

Arn M. Menconi Commissioner

ROUTT COUNTY SIGNATURE PAGE

Routt County has participated in the development of the Greater Sage Grouse Conservation Plan and concurs with the findings and direction. The Routt County Board of County Commissioners support the mission of the Plan to conserve and enhance Greater Sage-grouse population and habitats in Routt and Eagle Counties in ways that are compatible with existing and future land uses, thereby, insuring the opportunity for people to enjoy this wildlife resource and private land stewardship in perpetuity. Any actions undertaken by the county are strictly voluntary, however the county is dedicated to following the plan items designated as county actions to the best of its ability. Signing this plan shows the county's support, but doesn't forever commit the county to any particular action.

> COUNTY OF ROUTT, STATE OF COLORADO, By and Through Its BOARD OF COUNTY COMMISSIONERS

ATTEST:

einlan Kay Weinland

Clerk to the Board of County Commissioners

amey J. Stahoriak

Nancy J. Stahoviak Commissioner, Chairperson

Daniel R. Ellison

Commissioner

Douglas B. Monger Commissioner

The **Colorado Division of Wildlife** hereby states its intent and commitment to assist with and participate in the implementation of the *Northern Eagle/Southern Routt Greater Sage-Grouse Conservation Plan* as prepared by the Northern Eagle/Southern Routt Greater Sage-Grouse Work Group. Specific commitments made hereby are as follows:

- To provide one staff person to coordinate the implementation of this plan and represent the Division on the Northern Eagle/Southern Routt Greater Sage-Grouse Work Group, which consists of representatives from state and federal agencies, local government, conservation organizations, landowners, private industry, and interested members of the local community.
- To assume lead responsibility for the inventory and monitoring of Greater Sage-Grouse in Northern Eagle and Southern Routt counties, and to annually compile and report inventory and monitoring information.
- To assume lead responsibility for the reintroduction of Greater Sage-Grouse into formerly occupied habitats in Colorado.
- 4. To implement and enforce specific State statutes and Wildlife Commission Regulations (Colorado Revised Statutes, Title 33, Articles 3 and 6, and Colorado Wildlife Commission Regulations Chapter 3) that control the taking and possession of Greater Sage-Grouse in Colorado.
- 5. To make recommendations to, and cooperate with, other state and federal agencies, local governments, private landowners, and land developers to avoid, minimize, or mitigate negative impacts of development and other land uses on Greater Sage-Grouse populations and their habitats in Northern Eagle and Southern Routt counties.
- To make recommendations to, provide some funding for, and cooperate with, other state and federal agencies, local governments, private landowners, and conservation organizations to conserve and enhance Greater Sage-Grouse habitats in Northern Eagle and Southern Routt counties.
- To continue to support and conduct research on the population dynamics and habitat relationships of Greater Sage-Grouse in Colorado.

Performance of the commitments described above is contingent on adequate funding being made available and allocated to the signatory agency. This agreement shall not prohibit the signatory agency from engaging in management actions regarding Greater Sage-Grouse beyond those described in this agreement and in the Conservation Plan. This agreement shall become effective on the date of signing by the participating party and shall remain in effect until the signatory party chooses to terminate the agreement. The agreement may be terminated by providing 90 days written notice to the Northern Eagle/Southern Routt Greater Sage-Grouse Work Group.

Bruce McCloskey Director, Colorado Division of Wildlife

CONSERVATION AGREEMENT

The U.S. Fish and Wildlife Service-Western Colorado Ecological Services Field Office hereby states it intent to assist with and participate in the implementation of the Northern Eagle County and Southern Routt County Conservation Plan, as prepared by the Working Group. Signing of this agreement does not constitute a review under the Policy on Evaluating Conservation Efforts (PECE). The Service's endorsement of the Plan is not an indication that it will determine, under PECE, the Plan should be considered when the Service makes a listing determination for the greater sage-grouse, nor does the existence of this Plan necessarily result in the Service determining that listing is not warranted. By signing this agreement the Service shows support for the purpose, guiding principles, and scope of the conservation actions as stated in the Conservation Plan. Specific commitments made by the USFWS hereby are as follows:

- To pursue funding opportunities through available grants or funding sources for 1. implementation of the Conservation Plan.
- 2. To attempt to provide a representative to as many of the Working Group meetings as possible.
- 3. To use our authorities to review Federal projects and recommend measures to avoid or minimize impacts to the greater sage-grouse and its habitat.
- 4. To provide technical assistance for proposed projects as needed and requested.
- 5. To provide recommendations to address any issues of concern during future Conservation Plan revisions.

Performance of all activities described above is contingent on adequate funds and staff being made available and allocated to the signatory agency. This agreement shall not prohibit the signatory agency from engaging in management actions regarding greater sage-grouse conservation beyond those described in this agreement and in the Conservation Plan. However, such management actions should be coordinated with the Working Group.

This agreement shall become effective on the date of signature by the participating party, and shall remain in effect until the signatory party chooses to terminate the agreement, or the agreement is terminated by consent of the Working Group. Either the signatory party or the Working Group may terminate the agreement by providing 90 days written notification to the other party

llan R State

Allan R. Pfister, Western Colorado Supervisor U.S. Fish and Wildlife Service-Ecological Services

9/1/04 Date

CONSERVATION AGREEMENT

The USDA/Natural Resources Conservation Service hereby states its intent to assist with and participate in the implementation of the Northern Eagle/Southern Routt Greater Sage-Grouse Conservation Plan, as prepared by the Northern Eagle/Southern Routt Greater Sage-Grouse Work Group.

Performance of all activities described in the PLAN pertaining to the NRCS is contingent on adequate funds and staff being made available and allocated to the agency. This agreement shall become effective on the date of signature by the participating parties, and shall remain in effect until the parties choose to terminate the agreement, or the agreement is terminated by consent with the Northern Eagle/Southern Routt Greater Sage-Grouse Work Group.

771115 TOYL Lori Jazwick

District Conservationist, NRCS Routt County

Dennis Davidson District Conservationist, NRCS Eagle County

<u>08/30/04</u> Date

9-1-04 Date

CONSERVATION AGREEMENT

The USDA Forest Service, Medicine Bow-Routt National Forests hereby states its intent and commitment to assist with and participate in the implementation of the Northern Eagle County and Southern Routt County Greater Sage Grouse Conservation Plan as prepared by the Northern Eagle-Southern Routt Sage Grouse Work Group. Specific commitments made hereby are as follows:

- To implement conservation measures identified in the Northern Eagle and Southern Routt County Greater Sage Grouse Conservation Plan on Greater sage grouse habitat on the Routt National Forest.
- To exercise authority for maintenance of biological diversity on the Routt National Forest and for the conservation and management of Regional Forester's identified sensitive species, which includes the Greater sage grouse.
- To consider and address, if applicable, the issues identified in the Northern Eagle and Southern Routt County Greater Sage Grouse Conservation Plan in NEPA planning documents for activities proposed within Greater sage grouse habitat on the Routt National Forest.

Performance of all activities described above is contingent on adequate funds made available and allocated to the signatory agency. This agreement shall not prohibit the signatory agency from engaging in management actions regarding Greater sage grouse conservation beyond those described in this Conservation Plan. Such management actions should be coordinated with the Colorado Division of Wildlife.

This agreement shall become effective on the date of signature by the participating party, and shall remain in effect until the signatory party chooses to terminate the agreement, or the agreement is terminated by consent of the Working Group. Either the signatory party or the working group may terminate the agreement by providing 90 days written notification to the other party.

auf Peterm

Mary Peterson Forest Supervisor, Medicine Bow-Routt National Forests

8-26-04

The U.S. Forest Service, White River National Forest, hereby states its intent and commitment to assist and participate in the implementation of the Northern Eagle County and Southern Routt County Greater Sage-Grouse Conservation Plan as prepared by the Northern Eagle/Southern Routt Working Group. This agreement is in no way meant to be construed as a Forest Plan decision. All projects or management actions implemented through this plan will be subject to all laws, regulations, policies and procedures in effect at the time the action is implemented. Specific commitments made hereby are as follows:

- To manage, as outlined in the Conservation Plan, historic and currently occupied Greater Sage-Grouse habitats within the Eagle and Holy Cross Ranger Districts as a desirable objective of land management activities within the constraints of decisions of the White River National Forest Plan (2002) as revised.
- To consider information including conservation actions identified in the Northern Eagle County and Southern Routt County Greater Sage-Grouse Conservation Plan on Greater Sage-Grouse habitat on the Eagle and Holy Cross Ranger Districts.
- To exercise authority for maintenance of biological diversity on the White River National Forest and authority for the conservation and management of the Regional Forester's identified sensitive species, which includes the Greater Sage-Grouse.
- 4. To consider and address, if applicable, the issues identified in the Northern Eagle County and Southern Routt County Greater Sage-Grouse Conservation Plan in the NEPA planning documents for activities proposed within Greater Sage-Grouse habitat on the Eagle and Holy Cross Ranger Districts.

Performance of all activities described above is contingent on adequate funds being made available and allocated to the U. S. Forest Service. This agreement is neither a fiscal nor a funds obligating document. All other parties and their respective agencies or organizations will handle their own activities and utilize their own resources in pursuing these objectives. This agreement shall not prohibit the Forest Service or the cooperators in this plan from participating in similar activities with other public or private agencies, organizations, or private citizens. This agreement shall not prohibit the Forest Service from engaging in management actions regarding Greater Sage-Grouse conservation beyond those described in this conservation plan. Such management actions should be coordinated with the Colorado Division of Wildlife.

This agreement shall become effective on the date of signature by the participating parties and shall remain in effect until signatory party chooses to terminate the agreement, or the agreement is terminated by consent of the Working Group. Either the signatory agency or the working group may terminate the agreement by providing 90 days written notice to the other party.

Don Carroll, Aeting Forest Supervisor White River National Forest

2004

The U.S. Bureau of Land Management (Little Snake Field Office) hereby states its intent and commitment to assist with and participate in the implementation of the *Northern Eagle/Southern Routt Greater Sage-Grouse Conservation Plan*. This plan was prepared by a work group of affected stakeholders and is designed to conserve and enhance populations and habitats of Greater Sage-Grouse, a BLM sensitive species. This plan is in no way meant to be construed as a Resource Management Plan Decision. All projects or management actions implemented through these guidelines will be subject to site specific environmental analysis required under the National Environmental Policy Act. Specific commitments made hereby are as follows:

- 1. All proposed projects or actions funded, implemented or authorized by the BLM will be analyzed with respect to impacts on Greater Sage-Grouse and their habitats in accordance with the guidelines set forth in this plan.
- To implement the guidelines, conservation actions, and intent set forth in this plan within the constraints of existing laws, policies, regulations and management plans, and while considering the needs or implications to other species and multiple uses.
- To work with private landowners, companies, organizations and other state or federal agencies to implement necessary conservation actions to enhance Greater Sage-Grouse habitat as outlined in this plan.
- 4. To protect or mitigate any Greater Sage-Grouse populations and suitable habitat which may be located on BLM lands from negative impacts which may be caused by other land use activities. Authority for the protection of the Greater Sage-Grouse and its habitat is pursuant to provisions in the BLM Policy Manual and the Federal Land Policy and Management Act.

Performance of all activities described above is contingent on adequate staff and funding being allocated to the signatory agency. This agreement shall not prohibit the signatory agency from engaging in management actions regarding Greater Sage-Grouse conservation beyond those described in the agreement and in the Conservation Plan. Such management action should be coordinated with the Northern Eagle/Southern Routt Greater Sage-Grouse Work Group.

This agreement shall become effective on the date of signature by the participating party and shall remain in effect until the signatory party chooses to terminate the agreement, or the agreement is terminated by consent of the Northern Eagle/Southern Routt Greater Sage-Grouse Work Group. The agreement may be terminated by providing 90 days written to the Northern Eagle/Southern Routt Greater Sage-Grouse Work Group.

tral

John E. Husband, Little Snake Field Office Manager Bureau of Land Management, USDI

<u>9/1/04</u>

The U.S. Bureau of Land Management (Glenwood Springs Field Office) hereby states its intent and commitment to assist with and participate in the implementation of the Northern Eagle/Southern Routt Greater Sage-Grouse Conservation Plan. This plan was prepared by a work group of affected stakeholders and is designed to conserve and enhance populations and habitats of Greater Sage-Grouse, a BLM sensitive species. This plan is in no way meant to be construed as a Resource Management Plan Decision. All projects or management actions implemented through these guidelines will be subject to site specific environmental analysis required under the National Environmental Policy Act. Specific commitments made hereby are as follows:

- 1. All proposed projects or actions funded, implemented or authorized by the BLM will be analyzed with respect to impacts on Greater Sage-Grouse and their habitats in accordance with the guidelines set forth in this plan.
- 2. To implement the guidelines, conservation actions, and intent set forth in this plan within the constraints of existing laws, policies, regulations and management plans, and while considering the needs or implications to other species and multiple uses.
- 3. To work with private landowners, companies, organizations and other state or federal agencies to implement necessary conservation actions to enhance Greater Sage-Grouse habitat as outlined in this plan.
- 4. To protect or mitigate any Greater Sage-Grouse populations and suitable habitat which may be located on BLM lands from negative impacts which may be caused by other land use activities. Authority for the protection of the Greater Sage-Grouse and its habitat is pursuant to provisions in the BLM Policy Manual and the Federal Land Policy and Management Act.

Performance of all activities described above is contingent on adequate staff and funding being allocated to the signatory agency. This agreement shall not prohibit the signatory agency from engaging in management actions regarding Greater Sage-Grouse conservation beyond those described in the agreement and in the Conservation Plan. Such management action should be coordinated with the Northern Eagle/Southern Routt Greater Sage-Grouse Work Group.

This agreement shall become effective on the date of signature by the participating party and shall remain in effect until the signatory party chooses to terminate the agreement, or the agreement is terminated by consent of the Northern Eagle/Southern Routt Greater Sage-Grouse Work Group. The agreement may be terminated by providing 90 days written to the Northern Eagle/Southern Routt Greater Sage-Grouse Work Group.

omile mu

Jamje Connell, Glenwood Springs Field Office Bureau of Land Management, USDI

Sep +1, 2004 Date

RECEIVED BUREAU OF LAND MGMT. GLENWOOD SPRINGS, CO.

Conservation Agreement

2004 SEP 13 PM 4 38 The U.S. Bureau of Land Management (Kremmling Field Office) hereby states its intent and commitment to assist with and participate in the implementation of the Northern Eagle/Southern Routt Greater Sage-Grouse Conservation Plan. This plan was prepared by a work group of affected stakeholders and is designed to conserve and enhance populations and habitats of Greater Sage-Grouse, a BLM sensitive species. This plan is in no way meant to be construed as a Resource Management Plan Decision. All projects or management actions implemented through these guidelines will be subject to site specific environmental analysis required under the National Environmental Policy Act. Specific commitments made hereby are as follows:

- 1. All proposed projects or actions funded, implemented or authorized by the BLM will be analyzed with respect to impacts on Greater Sage-Grouse and their habitats in accordance with the guidelines set forth in this plan.
- 2. To implement the guidelines, conservation actions, and intent set forth in this plan within the constraints of existing laws, policies, regulations and management plans, and while considering the needs or implications to other species and multiple uses.
- 3. To work with private landowners, companies, organizations and other state or federal agencies to implement necessary conservation actions to enhance Greater Sage-Grouse habitat as outlined in this plan.
- 4. To protect or mitigate any Greater Sage-Grouse populations and suitable habitat which may be located on BLM lands from negative impacts which may be caused by other land use activities. Authority for the protection of the Greater Sage-Grouse and its habitat is pursuant to provisions in the BLM Policy Manual and the Federal Land Policy and Management Act.

Performance of all activities described above is contingent on adequate staff and funding being allocated to the signatory agency. This agreement shall not prohibit the signatory agency from engaging in management actions regarding Greater Sage-Grouse conservation beyond those described in the agreement and in the Conservation Plan. Such management action should be coordinated with the Northern Eagle/Southern Routt Greater Sage-Grouse Work Group.

This agreement shall become effective on the date of signature by the participating party and shall remain in effect until the signatory party chooses to terminate the agreement, or the agreement is terminated by consent of the Northern Eagle/Southern Routt Greater Sage-Grouse Work Group. The agreement may be terminated by providing 90 days written to the Northern Eagle/Southern Routt Greater Sage-Grouse Work Group.

9/10/04 Date

John Ruhs, Kremmling Field Office